Property Address: 100 Atlantic Avenue (Tax Lot 10-01-07) Woburn, MA 01801

Plan of Restricted Areas Lot IC - 31

104

Note: Pursuant to 310 CMR 40.1074(5), upon transfer of any interest in or a right to use the property or a portion thereof that is subject to this Notice of Activity and Use Limitation, the Notice of Activity and Use Limitation shall be incorporated either in full or by reference into all future deeds, easements, mortgages, leases, licenses, occupancy agreements or any other instrument of transfer. Within 30 days of so incorporating the Notice of Activity and Use Limitation in a deed that is recorded or registered, a copy of such deed shall be submitted to the Department of Environmental Protection.

NOTICE OF ACTIVITY AND USE LIMITATION

42 U.S.C. § 9601, et seq.; 40 CFR Part 300; M.G.L. c. 21E, § 6; and 310 CMR 40.0000

[Note: This Notice of Activity and Use Limitation has been filed pursuant to 310 CMR 40.0111 as part of an institutional control for a site that is both a federal Superfund site, listed on the National Priorities List pursuant to Section 105 of CERCLA, 42 U.S.C. § 9605, and a disposal site under M.G.L. c. 21E.]

Superfund Site Name: Industri-Plex Superfund Site

Site Location: Woburn, MA

EPA Site Identification Number: MAD076580950 MassDEP Release Tracking No.(s): 3-0001731

2021 01901607

Bk: 01188 Pg: 185 Cert#: 211735 Doc: NOT 12/13/2021 01:43 PM

WT 56 211735-1188-185 DTS 61,62,63.465 211736 1188-186

1901607

Industri-Plex Superfund Site Notice of Activity and Use Limitation Page 2 of 24

Property Address: 100 Atlantic Avenue (Tax Lot 10-01-07) Woburn, MA 01801 Plan of Restricted Areas Lot IC - 31

TABLE OF CONTENTS

1.	Terms and Conditions	7
2.	Definitions	7
3.	Activities and Uses Consistent with Maintaining the Remedy	7
4.	Activities and Uses Inconsistent with Maintaining the Remedy	10
5.	Obligations and Conditions Necessary to Maintain the Remedy	12
6.	Emergency Excavation	16
7.	Proposed Changes in Activities and Uses; Amendments	18
8.	Notices; Change of Address	18
9.	Violations	20
10.	Incorporation into Deeds, Mortgages, Leases and Instruments of Transfer	20
11.	Reservation of Rights	20
Exh	<u>ibits</u>	
A.	Definitions	

	*	~		
Α.	110	tın	иn	ons
л.		ш		ULIS

- Legal Description of the Property B.
- Photo-reduced copy of the Plan of Restricted Areas C.
- Legal Description of the Restricted Areas D.
- Monsanto and ICI NAUL Use Request and Consent Letter E.
- F. EPA and MassDEP NAUL Use Approval and Consent Letter
- Owner NAUL Use Consent G.
- IC Design Statement H.
- Work Protocols I.
- J. Cover Inspection Plan [for Class C and Class D Land only]
- K. Evidence of Authority

Industri-Plex Superfund Site Notice of Activity and Use Limitation Page 3 of 24 Property Address: 100 Atlantic Avenue (Tax Lot 10-01-07) Woburn, MA 01801
Plan of Restricted Areas Lot IC – 31

This Notice of Activity and Use Limitation ("Notice") is made as of this 31st day of August, 2021, by Salvatore Amico. as a successor Trustee to Christopher Gordon, Trustee of RTC Realty Trust, a Massachusetts nominee trust established under Declaration of Trust dated June 9, 1998 and registered as Document Number 1068777, as noted on Certificate of Title No. 211735 filed with the Land Registration Office of the Middlesex South Registry of Deeds ("Land Registration Office"), having an address c/o Massachusetts Port Authority, One Harborside Drive, Suite 200S, East Boston, Suffolk County, Massachusetts 02128, together with his successors and assigns ("Owner"). All capitalized terms used herein without definition shall have the meaning given to them in Exhibit A ("Definitions"), attached hereto and made a part of hereof; or if not defined therein, then as ascribed to them in the consent decree entered on April 24, 1989 by the United States District Court for the District of Massachusetts in the matter styled United States v. Stauffer Chemical Company et al., Civil Action No. 89-0195-MC, and the Commonwealth of Massachusetts v. Stauffer Chemical Company et al., Civil Action No. 89-0196-MC and recorded at the Middlesex South Registry of Deeds (the "Registry") in Book 19837, Page 476 (the "Consent Decree"); the Comprehensive Environmental Response, Compensation, and Liability Act of 1980, 42 U.S.C. §9601, et seq., as amended ("CERCLA"); the National Contingency Plan, 40 C.F.R. 300.400, et seq. (the "NCP"), as amended; the Massachusetts Oil and Hazardous Materials Release, Prevention and Response Act, M.G.L. c. 21E, as amended ("Chapter 21E"); and the Massachusetts Contingency Plan, 310 CMR 40.0000, as amended (the "MCP"), as applicable.

WITNESSETH:

WHEREAS, Salvatore Amico, as Trustee of RTC Realty Trust, is the owner in fee simple of that certain parcel(s) of land located in the City of Woburn, Middlesex County, Massachusetts with all the buildings and improvements thereon, if any, pursuant to (i) a deed dated June 5, 1998, filed with the Land Registration Office on June 12, 1998, as Document No. 1068776, creating Certificate of Title No. 211735 and (ii) a deed dated June 9, 1998 filed with the Land Registration Office on June 12, 1998, as Document No. 1068778, creating Certificate of Title No. 211736. Said parcels of land, which are collectively referred to as the "Property", are more particularly bounded and described in Exhibit B ("Legal Description of the Property"), attached hereto and made a part hereof;

WHEREAS, the Property is shown as (i) Lot 56 on Land Court Plan No. 7312Y dated October 21, 1996, filed and recorded on October 28, 1999 with Certificate of Title 211735 in Book 1188, Page 185; (ii) Lots 61, 62, and 63 on Land Court Plan No. 7312Z dated October 21, 1996, filed and recorded on January 18, 2000 with Certificates of Title 211736 and 209396 in Book 1188, Page 186; and (iii) Lot 65 on Land Court Plan No. 7312-1 dated October 21, 1996, filed and recorded on December 13, 1999 with Certificate of Title 211736 in Book 1188, Page 186;

Industri-Plex Superfund Site Notice of Activity and Use Limitation Page 4 of 24 Property Address: 100 Atlantic Avenue (Tax Lot 10-01-07) Woburn, MA 01801
Plan of Restricted Areas Lot IC – 31

WHEREAS, those certain portions of the Property subject to this Notice have each been designated a certain "class of land," such classes of land being Class B Land and Class C Land (collectively, all of the foregoing restricted areas comprising the "Restricted Areas"), said Restricted Areas being identified on a certain plan consisting of nine (9) sheets, entitled "Plan of Restricted Areas (Locus & Survey Control Network) prepared for: (now or formerly) RTC Realty Trust, Lot IC-31, Woburn, Massachusetts", prepared by Fieldstone Land Consultants, PLLC, dated March 9, 2020, and recorded in the Registry as Plan No. 314 of 2021 (the "Plan of Restricted Areas"); a photo-reduced copy of which is attached hereto as Exhibit C;

WHEREAS, a legal description of the Restricted Areas by metes and bounds is set forth in Exhibit D ("Legal Description of the Restricted Areas"), attached hereto and made a part hereof;

WHEREAS, the land court bearing system upon which Land Court Plans No. 7312Y, 7312Z, and 7312-1 and the Legal Description of the Property are based is orientated 0° 0' 51" in a clockwise direction from the project orientation upon which the Plan of Restricted Areas and the Legal Description of the Restricted Areas are based, all as described in more detail in Note No. 7 to the first page of the Plan of Restricted Areas;

WHEREAS, pursuant to Section 105 of CERCLA, 42 U.S.C. § 9605, and the National Contingency Plan, 40 CFR §§ 300.1, et seq. (the "NCP"), the United States Environmental Protection Agency, an agency established under the laws of the United States ("EPA"), having its New England regional office at Five Post Office Square, Boston, Massachusetts 02109, placed land containing the Property on the National Priorities List, set forth at 40.C.F.R. Part 300, Appendix B, by publication in the Federal Register on September 8, 1983, 48 Fed. Reg. 40658, due to a release of hazardous substances, as that term is defined by Section 104 of CERCLA, 42 U.S.C. § 9604 ("Hazardous Substances"), such land being a federal Superfund Site known as the Industri-Plex Superfund Site ("Superfund Site", or "Site");

WHEREAS, pursuant to Chapter 21E and the MCP, the Massachusetts Department of Environmental Protection, an agency established under the laws of the Commonwealth of Massachusetts, having its principal office at One Winter Street, Boston, Massachusetts 02108 ("MassDEP"), assigned to releases of oil and/or hazardous materials occurring at, from or onto the Property (MassDEP Release Tracking Number 3-0001731), and all places where such oil and/or hazardous materials have come to be located, are a disposal site under Chapter 21E and the MCP (the "Disposal Site");

WHEREAS, EPA regulates activities at disposal sites pursuant to CERCLA and the NCP; and MassDEP regulates activities at disposal sites pursuant to Chapter 21E and the MCP;

WHEREAS, in a document entitled, "Record of Decision, Industri-Plex Superfund Site, Woburn, Massachusetts," dated September 30, 1986 (the "ROD"), said ROD being on file at the EPA Region I Record Center located at Five Post Office Square, Boston, Massachusetts ("EPA Region 1 Record Center"), EPA, with the concurrence of MassDEP, as evidenced by a letter of concurrence, from S. Russell Sylva, Commissioner, to Michael Deland, Regional Administrator,

Industri-Plex Superfund Site
Notice of Activity and Use Limitation
Page 5 of 24

Property Address: 100 Atlantic Avenue (Tax Lot 10-01-07) Woburn, MA 01801
Plan of Restricted Areas Lot IC - 31

dated September 29, 1986, has selected one or more response actions (collectively, the "Remedy") for the Superfund Site in accordance with CERCLA and the NCP; which Remedy includes and requires Institutional Controls in the nature of deed restrictions to ensure the long-term effectiveness of the Remedy by preventing certain activities and uses in the Restricted Areas, and by requiring certain operations and maintenance activities; and may select further response actions for the Site;

WHEREAS, pursuant to Attachment B ("Institutional Controls") of Appendix I ("Remedial Design/Action Plan") of the Consent Decree, the paramount purpose of the institutional controls is the preservation of the continued effectiveness of the remedial actions in order to protect human health and the environment; and to the extent that it is feasible to do so consistent with this paramount purpose, EPA and MassDEP may permit designs of institutional controls that permit the greatest possible use and enjoyment of the Site or parts of the Site;

WHEREAS, Stauffer Chemical Company, Stauffer Management Company, ICI American Holdings, Inc., and Monsanto Company, and/or their successors and assigns, ("the Affected Settling Defendants") request approval for and consent to the use of Institutional Controls in the nature of a notice of activity and use limitation at the Property, rather than Institutional Controls in the nature of deed restrictions, as shown in the Monsanto and ICI NAUL Use Request and Consent Letter, attached hereto as Exhibit E and made a part hereof;

WHEREAS, EPA and MassDEP consent to the use of Institutional Controls in the nature of a notice of activity and use limitation at the Property, rather than Institutional Controls in the nature of deed restrictions; as shown in the EPA and DEP NAUL Use Approval and Consent Letter attached hereto as Exhibit F and made a part hereof;

WHEREAS, Owner is a Settling Party to the Consent Decree or a Successor-in-Title to such Settling Party, under Section X of the Consent Decree, Owner is obligated to establish and comply with Institutional Controls (as that term is defined in the Consent Decree) with respect to the Property;

WHEREAS, Owner consents to the use of Institutional Controls in the nature of a notice of activity and use limitation at the Property, rather than Institutional Controls in the nature of deed restrictions, as shown in the Owner NAUL Use Consent attached hereto as Exhibit G and made a part hereof;

WHEREAS, in a document entitled "Institutional Control Design Statement Industri-Plex Superfund Site Operable Unit 1," dated November 16, 2016 (the "IC Design Statement"), said IC Design Statement being attached hereto as Exhibit H, EPA approved a remedial design for land use restrictions and other Institutional Controls at the Superfund Site;

WHEREAS, the IC Design Statement contains a description of the basis for land use restrictions, and the release event(s) or site history that resulted in the contaminated media subject to this Notice, including (a) a statement that specifies why the Notice is necessary to the Remedy; (b) a description of the release event(s) or site history that resulted in the contaminated

Industri-Plex Superfund Site Notice of Activity and Use Limitation Page 6 of 24 Property Address: 100 Atlantic Avenue (Tax Lot 10-01-07) Woburn, MA 01801
Plan of Restricted Areas Lot IC - 31

media subject to the Notice (i.e., date of the release(s), to the extent known, release volumes(s), and response actions taken to address the release(s)); (c) a description of the contaminated media (i.e., media type(s) and approximate vertical and horizontal extent) subject to the Notice, (d) a statement of which activities and uses are consistent, and which are inconsistent, with maintaining the Remedy, and (e) a description of all other components of the institutional and land use controls at the Property;

WHEREAS, pursuant to 310 CMR 40.0111(1), MassDEP shall deem response actions at a disposal site subject to CERCLA adequately regulated for purposes of compliance with the MCP provided certain enumerated conditions are satisfied, including disposal sites subject to CERCLA with respect to which MassDEP has issued a letter of concurrence;

WHEREAS, pursuant to 310 CMR 40.0111, land use controls may be implemented at disposal sites deemed adequately regulated under CERCLA by means of a Notice of Activity and Use Limitation:

WHEREAS, pursuant to 310 CMR 40.0111(10), disposal sites adequately regulated under CERCLA at which (a) remedial actions have been completed in accordance with the ROD for the site, (b) subsequent design, construction, and other pertinent plans have been approved by EPA, and (c) EPA has certified completion of the remedial action, will be considered to have achieved a Permanent Solution under M.G.L. c. 21E and the MCP for those hazardous substances subject to such remedial actions;

WHEREAS, the Plan of Restricted Areas shows the relationship of the Property and the Restricted Areas to the boundaries of the Superfund Site and Disposal Site, to the extent such boundaries have been established;

WHEREAS, the Property is situated within the Site, which Site contains Class A Land, Class B Land, Class C Land, and Class D Land, as defined herein in Exhibit A ("Definitions");

WHEREAS, Owner is a Settler, a trust established by the Consent Decree known as the Custodial Trust, or successor in title to either, pursuant to the Consent Decree;

WHEREAS, pursuant to the Consent Decree, all Settlers who are landowners, the Custodial Trust, and their respective successors in title, are required to inaugurate these Institutional Controls; and

WHEREAS, pursuant to the Consent Decree, in the event that any Settler who is a landowner, the Custodial Trust, and their respective successors in title, (i) fails to comply with any requirement of Section X of the Consent Decree (relating to Institutional Controls), including without limitation the requirement in Section X.A. that: "No Settler or Successor-in-Title shall cause or permit the disturbance or modification of any cap or cover to be constructed at the Site, or of any ground-covering structure or feature currently existing or to be constructed at the Site, except in accordance with the mechanisms and procedures developed as Institutional

Industri-Plex Superfund Site Notice of Activity and Use Limitation Page 7 of 24 Property Address: 100 Atlantic Avenue (Tax Lot 10-01-07) Woburn, MA 01801 Plan of Restricted Areas Lot IC - 31

Controls, or otherwise in accordance with this Consent Decree." or (ii) refuses or denies access to property required by Section XV.A of the Consent Decree, may be required to pay to EPA and the Commonwealth stipulated penalties, as identified in Section XXIII.C. of the Consent Decree;

NOW, THEREFORE, notice is hereby given that the activity and use limitations required by the ROD, the Consent Decree, and more particularly set forth in the IC Design Statement are as follows:

- 1. Terms and Conditions. The terms and conditions of said Institutional Controls are set forth, below, and in Exhibit A ("Definitions"), Exhibit B ("Legal Description of the Property"), Exhibit D ("Legal Description of the Restricted Areas"), Exhibit E ("Monsanto and ICI NAUL Use Request and Consent Letter"), Exhibit F ("EPA and MassDEP NAUL Use Approval and Consent Letter"), Exhibit G ("Owner NAUL Use Consent"), Exhibit H ("IC Design Statement"), Exhibit I ("Work Protocols"), and Exhibit J ("Cover Inspection Plan") to this instrument, all of which are attached hereto and made a part hereof, as aforesaid.
- 2. <u>Definitions</u>. The terms used in the Institutional Controls, including all appendices, shall have the meanings set forth in Exhibit A ("Definitions"), or if not defined therein, then as ascribed to them in the Consent Decree, in Section 101 of CERCLA, in the NCP, in Section 2 of Chapter 21E, and/or in the MCP, as applicable.
- 3. Activities and Uses Consistent with Maintaining the Remedy. The following Activities and Uses are consistent with maintaining the Remedy for Class D Land, Class C Land, Class B Land and Class A Land, respectively, as such classes of land are specified below, and, as such, may occur in, on, upon, through, over and under the following Restricted Areas, or portions thereof, which are situated within the Property, without compromising the Permanent Solution that has been achieved for the Site:

A. For Class D Land:

- i. excavation or other disturbance of the Engineered Cover for the limited purposes of landscaping and horticulture, using only herbaceous and small woody, shallow-rooted plants which will not penetrate or otherwise adversely affect the geotextile or geomembrane portion of the Engineered Cover; and installing, maintaining and repairing fences, irrigation systems and/or exterior lighting systems, if:
 - a. such excavation or other disturbance, if within twelve (12) inches of the geotextile or geomembrane, is conducted solely by hand (i.e., without the use of any power equipment or power tools);
 - b. such excavation or other disturbance does not penetrate the geotextile or geomembrane portion of the Engineered Cover;
 - c. such excavation or other disturbance, including any associated temporary on-site storage of excavate, is conducted in a timely manner;

Industri-Plex Superfund Site Notice of Activity and Use Limitation Page 8 of 24 Property Address: 100 Atlantic Avenue (Tax Lot 10-01-07) Woburn, MA 01801
Plan of Restricted Areas Lot IC - 31

- d. any disturbed portion of such Engineered Cover is restored to its original thickness or greater and to the same type of Cover, both as shown on the As Built Records and/or Cover Certification Report, immediately upon completion of the excavation or other disturbance; and
- e. no project involving work conducted under this provision exceeds sixty (60) days in duration;
- ii. disturbance of the Cover for the purpose of performing Normal Maintenance, subject to the following conditions:
 - such disturbance is capable of being conducted, and is being conducted, without exposing or coming into contact with the soil or groundwater underlying the Cover; and
 - b. such disturbance does not result in a Permanent Cover Modification; and
- iii. extraction and use of groundwater for the purposes of sampling monitoring wells, if such extracted groundwater is disposed of in accordance with applicable federal, State or local laws, regulations or ordinances.

B. For Class C Land:

- i. excavation or other disturbance of the Engineered Cover for the limited purposes of landscaping and horticulture, using only herbaceous and small woody, shallow-rooted plants which will not penetrate or otherwise adversely affect the geotextile or geomembrane portion of the Engineered Cover; and installing, maintaining and repairing fences, irrigation systems and/or exterior lighting systems if:
 - a. such excavation or other disturbance, if within twelve (12) inches of the geotextile or geomembrane, is conducted solely by hand (i.e., without the use of any power equipment or power tools);
 - b. such excavation or other disturbance does not penetrate the geotextile or geomembrane portion of the Engineered Cover;
 - c. such excavation or other disturbance, including any associated temporary on-site storage of excavate, is conducted in a timely manner;
 - d. any disturbed portion of such Engineered Cover is restored to its original thickness or greater and to the same type of Cover, both as shown on the As Built Records and/or Cover Certification Report, immediately upon completion of the excavation or other disturbance; and
 - e. no project involving work conducted under this provision exceeds sixty (60) days in duration;

Industri-Plex Superfund Site Notice of Activity and Use Limitation Page 9 of 24 Property Address: 100 Atlantic Avenue (Tax Lot 10-01-07) Woburn, MA 01801 Plan of Restricted Areas Lot IC - 31

- ii. disturbance of the Cover for the purpose of performing Normal Maintenance, subject to the following conditions:
 - a. such disturbance is capable of being conducted, and is conducted, without exposing or coming into contact with the soil or groundwater underlying the Cover; and
 - b. such disturbance does not result in a Permanent Cover Modification; and
- iii. extraction and use of groundwater for the purposes of sampling monitoring wells, if such extracted groundwater is disposed of in accordance with applicable federal, State or local laws, regulations or ordinances.

C. For Class B Land:

- i. excavation and backfilling outside the boundaries of Clean Corridors, including the removal of debris and accumulated soil and sediment from drainage areas and structures (e.g., culverts, channels, basins) if:
 - a. the total volume of material excavated anywhere within the Property does not exceed ten (10) cubic yards;
 - b. the depth of the excavation does not exceed three (3) feet;
 - c. such excavation shall only be permitted provided that no soil is disposed of, or is required to be disposed of, off of the Property; and
 - d. such excavation, including any associated temporary on-site storage of excavate, is conducted in a timely manner; not to exceed sixty (60) days in duration;
- ii. excavation and backfilling within the boundaries of Clean Corridors:
 - a. such excavation is only within the bounds of the geotextile or other material bounding the Clean Corridors, and does not penetrate such geotextile or other material nor otherwise disturb the soil or other material outside such bounds; and
 - b. such excavation, if within twelve (12) inches of the geotextile, is conducted solely by hand (i.e., without the use of any power equipment or power tools); and
- iii. extraction and use of groundwater for the purposes of sampling monitoring wells, provided such extracted groundwater is disposed of in accordance with applicable federal, State or local laws, regulations or ordinances.

Industri-Plex Superfund Site
Notice of Activity and Use Limitation
Page 10 of 24

Property Address: 100 Atlantic Avenue (Tax Lot 10-01-07) Woburn, MA 01801
Plan of Restricted Areas Lot IC - 31

D. For Class A Land:

- i. extraction and use of groundwater for the purposes of sampling monitoring wells, if such extracted groundwater is disposed of in accordance with applicable federal, State or local laws, regulations or ordinances.
- 4. Activities and Uses Inconsistent With Maintaining The Remedy. The following Activities and Uses are inconsistent with maintaining the Remedy for Class D Land, Class C Land, Class B Land and Class A Land, or portions thereof, which are situated within the Property, and, as such, may not occur in, on, upon, through, over or under the following Restricted Areas, without compromising the Permanent Solution that has been achieved for the Site:

A. For Class D Land:

- i. excavating, drilling, or otherwise disturbing the Cover and/or the soil underlying the Cover, unless in strict compliance with the Work Protocols;
- ii. extracting, pumping, consuming, exposing, or otherwise using groundwater, unless in strict compliance with the Work Protocols;
- iii. planting vegetation which would impair the effectiveness of the Cover, including, without limitation, deep-rooted trees and other vegetation the roots of which would likely grow to breach or otherwise impair the geotextile or geomembrane portion of the Cover;
- iv. commercial or industrial activity or use;
- v. residential activity or use;
- vi. daycare or school activity or use;
- vii. agricultural activity or use; or
- viii. any activity or use which would interfere with, or would be reasonably likely to interfere with, the implementation, effectiveness, integrity, operation or maintenance of the Remedy.

B. For Class C Land:

- i. excavating, drilling, or otherwise disturbing the Cover and/or the soil underlying the Cover, unless in strict compliance with the Work Protocols;
- ii. extracting, pumping, consuming, exposing or otherwise using groundwater, unless in strict compliance with the Work Protocols;

Industri-Plex Superfund Site Notice of Activity and Use Limitation Page 11 of 24 Property Address: 100 Atlantic Avenue (Tax Lot 10-01-07) Woburn, MA 01801 Plan of Restricted Areas Lot IC – 31

- iii. planting vegetation which would impair the effectiveness of the Cover, including without limitation deep-rooted trees and other vegetation the roots of which would likely grow to breach or otherwise impair the geotextile or geomembrane portion of the Engineered Cover;
- iv. residential activity or use;
- v. daycare or school activity or use;
- vi. agricultural activity or use; or
- vii. any activity or use which would interfere with, or would be reasonably likely to interfere with, the implementation, effectiveness, integrity, operation or maintenance of the Remedy.

C. For Class B Land:

- i. excavating, drilling, or otherwise disturbing the soil or ground covering features, including building foundations, slabs and/or underlying soils, unless in strict compliance with the Work Protocols;
- ii. extracting, pumping, consuming, exposing or otherwise using groundwater, unless in strict compliance with the Work Protocols;
- iii. residential activity or use;
- iv. daycare or school activity or use:
- v. agricultural activity or use; or
- vi. any activity or use which would interfere with, or would be reasonably likely to interfere with, the implementation, effectiveness, integrity, operation or maintenance of the Remedy.

D. For Class A Land:

- i. extracting, pumping, consuming, exposing or otherwise using groundwater, unless in strict compliance with the Work Protocols;
- ii. residential activity or use;
- iii. daycare or school activity or use: or

Industri-Plex Superfund Site Notice of Activity and Use Limitation Page 12 of 24 Property Address: 100 Atlantic Avenue (Tax Lot 10-01-07) Woburn, MA 01801
Plan of Restricted Areas Lot IC - 31

- iv. any activity or use which would interfere with, or would be reasonably likely to interfere with, the implementation, effectiveness, integrity, operation or maintenance of the Remedy.
- 5. Obligations and Conditions Necessary to Maintain the Remedy. The following obligations and/or conditions are necessary and shall be undertaken at each OU1 Property to maintain the Remedy and to avoid compromising the Permanent Solution that has been achieved for the Site:
 - A. Inspection, Inspection Report. Owner must engage an Independent Professional or a Professional Engineer (P.E. Civil), who: (i) familiarizes himself with the Property and that portion of the Remedy situated on the Property and on any abutting properties, including the activities and uses inconsistent with maintaining the Remedy listed in this Notice and any related construction plans and documentation (including, if the Property contains any Class C Land or Class D Land, the As Built Records and/or the Cover Certification Report); (ii) conducts periodic visual, non-intrusive inspections of the Restricted Areas to ensure that Owner is in compliance with these restrictions; and, (iii) if the Property contains any Class C Land or Class D Land, also conducts periodic visual, non-intrusive inspections of the Cover in order to monitor its condition and protectiveness to ensure that it is maintained in accordance with the As Built Records and/or the Cover Certification Report, as the case may be. Performance of this obligation includes the following:
 - i. Conducting all such inspections at least once every calendar year during the three-month period beginning on March 1st and ending on May 31st, or with such greater frequency as the Independent Professional or Professional Engineer, MassDEP and EPA, or Owner may determine is warranted taking into consideration the particular activities and uses at the Property and, if applicable, the condition of the Cover; and, if the Property contains any Class C Land or Class D Land, within seven (7) days of receipt of written notice from MassDEP and EPA of the occurrence of a twenty-five (25) year, twenty-four (24) hour storm event; or, with the written approval of MassDEP and EPA, with such lesser frequency as MassDEP and EPA, in their sole discretion, may determine is warranted taking into consideration the particular activities and uses at the Property.
 - ii. No later than fourteen (14) days after conducting each such inspection, Owner must submit to MassDEP and EPA, respectively, with a copy to Settlers, a written inspection report, prepared by the Independent Professional or Professional Engineer who performed the inspection, summarizing the results of the inspection and stating:
 - a. whether any activities or uses inconsistent with maintaining the Remedy have occurred or are occurring on the Property;

Industri-Plex Superfund Site
Notice of Activity and Use Limitation
Page 13 of 24

Property Address: 100 Atlantic Avenue (Tax Lot 10-01-07) Woburn, MA 01801
Plan of Restricted Areas Lot IC - 31

- b. if applicable, whether the Cover is in good condition and repair;
- c. including any supporting information upon which such determinations are based, as applicable; and
- d. including with each such inspection report a written statement, signed by Owner, stating that (a) Owner has personally reviewed the inspection report and that (b) the inspection report is true, accurate and complete; if Owner is a corporate entity, a duly authorized officer of the corporation must sign the inspection report on behalf of Owner.
- iii. All inspections and reports required for Class C Land and Class D Land pursuant to this subparagraph 5.A. must be performed and prepared, respectively, in accordance with the Cover Inspection Plan, set forth in Exhibit J ("Cover Inspection Plan").
- B. Normal Maintenance. The provisions of this subparagraph 5.B. only apply if the Property contains Class C Land or Class D Land. Owner must perform Normal Maintenance of Class C Land and Class D Land, in a timely fashion as required to maintain the integrity and effectiveness of that portion of the Remedy situated on the Property, and no later than ninety (90) days from the time when Owner first knows or reasonably should have known of the condition requiring the performance of such Normal Maintenance. In determining whether Normal Maintenance is needed, and in the performance of Normal Maintenance, Owner must consider not only information that a landowner would ordinarily possess, but also information contained in the Cover Certification Report and obtained during the inspections performed at the Property pursuant to subparagraph 5.A ("Inspection, Inspection Report").
 - i. Provided, however, that in the event that Owner believes that such Normal Maintenance is needed as the result of a Defect in the Remedy, then in lieu of performing such Normal Maintenance within the required time period set forth above, Owner may instead, within the same time period, submit a written request to EPA for a determination under the Consent Decree of whether such Normal Maintenance is needed as the result of a Defect in the Remedy. Owner must provide a copy of such submittal to MassDEP and Settlers. Owner's submittal must include a written statement by an Independent Professional asserting that, in his or her professional opinion, the need for such Normal Maintenance is due to a Defect in the Remedy, and explaining the basis for such opinion. This statement must be signed by the Independent Professional, and must be accompanied by his or her supporting analysis, and other documentation as appropriate. The time period for this submittal may only be extended with the prior, written approval of MassDEP and EPA.
 - ii. If EPA determines, pursuant to the Consent Decree, that such Normal Maintenance is needed as the result of a Defect in the Remedy, then Owner's

Industri-Plex Superfund Site
Notice of Activity and Use Limitation
Page 14 of 24

Property Address: 100 Atlantic Avenue (Tax Lot 10-01-07) Woburn, MA 01801 Plan of Restricted Areas Lot IC - 31

obligations to fund and perform such Normal Maintenance would be determined (along with those of other parties bound under Section IV.A of the Consent Decree) pursuant to and in accordance with the terms and provisions of the Consent Decree and its appendices, including without limitation Sections VII.A, VII.B, VII.C(8) and X.D of the Consent Decree and Section F.3.e of Appendix I (Remedial Design/Action Plan) of the Consent Decree. Otherwise, Owner must fund and perform such Normal Maintenance in accordance with the terms and provisions of this Notice.

- iii. Nothing herein is intended to impair or otherwise affect whatever rights Owner may possess pursuant to the Consent Decree, if any, to pursue and obtain recovery from any other person or entity for costs associated with Normal Maintenance.
- C. Operation and Maintenance Plan. The provisions of this subparagraph 5.C. only apply if the Property contains Class C Land or Class D Land. Owner may be obligated to fund and implement the activities required by the Operation and Maintenance Plan at the Property, in accordance with the terms and provisions of the Consent Decree, including without limitation its appendices, and any obligations under this Notice would not limit or modify any additional obligations to perform such activities on the Property or elsewhere within the Site under the Consent Decree, including without limitation its appendices.
- D. <u>Remedy Failure: Preliminary Action, Notification and Repair</u>. The provisions of this subparagraph 5.D. only apply if the Property contains Class C Land or Class D Land.
 - i. In the event of any Remedy Failure, Owner must immediately implement such preliminary action as is reasonably necessary to prevent potential human exposure to, and/or releases of, soil and/or groundwater due to the Remedy Failure.
 - ii. Unless the work necessary to repair the Remedy Failure falls within the definition of Normal Maintenance, Owner must notify MassDEP, EPA, and Settlers of such Remedy Failure, orally no more than twenty-four (24) hours from the time Owner first knows or reasonably should have known of such Remedy Failure, and in writing no more than five (5) business days from the time that Owner first knows or reasonably should have known of such Remedy Failure.
 - iii. Owner must, within twenty-one (21) days of such written notification, prepare and submit to MassDEP and EPA, respectively, with a copy to Settlers, a work plan for the repair of the Remedy Failure, in accordance with the Work Protocols. After submittal of such work plan and any review and approval required pursuant to the Work Protocols, Owner must promptly conduct the

Industri-Plex Superfund Site Notice of Activity and Use Limitation Page 15 of 24 Property Address: 100 Atlantic Avenue (Tax Lot 10-01-07) Woburn, MA 01801
Plan of Restricted Areas Lot IC – 31

repair in accordance with such work plan and otherwise comply with all applicable requirements of the Work Protocols.

- iv. Provided, however, that in the event that Owner believes that such Remedy Failure is the result of a Defect in the Remedy, then in lieu of submitting such work plan within twenty-one (21) days of the date when such written notification is due, Owner may instead, within the same time period, submit a written request to EPA for a determination under the Consent Decree of whether such Remedy Failure is the result of a Defect in the Remedy. Owner must provide a copy of such submittal to MassDEP and Settlers. Owner's submittal must include a written statement by an Independent Professional asserting that, in his or her professional opinion, the Remedy Failure is the result of a Defect in the Remedy, and explaining the basis for such opinion. This statement must be signed by the Independent Professional, and must be accompanied by his or her supporting analysis, and other documentation as appropriate. The time period for this submittal may only be extended with the prior, written approval of MassDEP and EPA.
- v. If EPA determines, pursuant to the Consent Decree, that such Remedy Failure is the result of a Defect in the Remedy, then Owner's obligations to fund and perform response actions to cure the Remedy Failure, beyond those response actions taken pursuant to subparagraph 5.D.i., above, would be determined (along with those of other parties bound under Section IV.A of the Consent Decree) pursuant to and in accordance with the terms and provisions of the Consent Decree and its appendices, including without limitation Sections VII.A, VII.B, VII.C(8) and X.D of the Consent Decree and Section F.3.e of Appendix I ("Remedial Design/Action Plan") to the Consent Decree. Otherwise, Owner must fund and perform response actions to cure such Remedy Failure in accordance with this Notice.
- vi. Nothing herein would impair or otherwise affect whatever rights Owner may possess pursuant to the Consent Decree, if any, to pursue and obtain recovery from any other person or entity for costs incurred to cure a Remedy Failure.
- E. <u>Notification of Other Violations</u>. Owner must timely notify MassDEP and EPA of any violation of this Notice of which Owner becomes aware, except to the extent otherwise required or waived in subparagraph 5.D, above.
- F. Permit and Approval Related Notifications.
 - Owner, at the time that it submits any application to obtain a permit or approval from any governmental or other authority for any use or activity within the Restricted Areas, must provide that authority with a copy of this Notice and with written notification of the nature and extent of the restrictions on activities and uses established herein.

1 1 1 1 1

Industri-Plex Superfund Site Notice of Activity and Use Limitation Page 16 of 24 Property Address: 100 Atlantic Avenue (Tax Lot 10-01-07) Woburn, MA 01801
Plan of Restricted Areas Lot IC – 31

- ii. Owner, at the time that it submits any building permit application for construction within the Restricted Areas to the City of Woburn, must submit to MassDEP and EPA a copy of its building permit application, and, upon receipt, a copy of any certificate of use and occupancy or other final permit or approval issued in connection with its building permit application.
- 6. <u>Emergency Excavation</u>. If it becomes necessary to excavate within the Restricted Areas as part of a response to an emergency (for example, repairing utility lines or responding to a fire or flood), the provisions of Paragraph 4 ("Activities and Uses Inconsistent with Maintaining the Remedy"), above, which would otherwise restrict such excavation, shall be temporarily suspended with respect to such excavation to the extent necessary to permit such response, provided that the Owner satisfies the following:
 - A. orally notifies the following persons of such emergency as soon as possible but no later than two (2) hours after having learned of such emergency, and referencing this Notice:
 - EPA National Response Center at (800) 424-8802 and EPA Region 1, Superfund and Emergency Management Division, Emergency Planning and Response Branch at (617) 918-1236; and
 - ii. MassDEP Emergency Response at (888) 304-1133 and MassDEP Northeast Regional Office of Emergency Response Section at (978) 694-3200;
 - or such other persons as MassDEP and EPA, respectively, may identify in writing, from time to time, to Owner for such oral emergency response notifications;
 - B. notifies EPA and MassDEP in writing of such emergency no later than five (5) days after having learned of such emergency, such notifications to be sent to the following addresses:
 - i. Industri-Plex Site Remedial Project Manager US EPA Region 1 – New England
 5 Post Office Square, Suite 100
 Mail Code: 07-4
 Boston, MA 02109-3912; and
 - Department of Environmental Protection Bureau of Waste Site Cleanup One Winter Street, 3rd Floor Boston, MA 02108

Industri-Plex Superfund Site Notice of Activity and Use Limitation Page 17 of 24 Property Address: 100 Atlantic Avenue (Tax Lot 10-01-07) Woburn, MA 01801
Plan of Restricted Areas Lot IC – 31

Attention: Industri-Plex Superfund Site Project Manager;

iii. Coordinator for the Settling Parties Mr. Todd Majer
c/o de maximis, inc.
200 Day Hill Road
Suite 200
Windsor, CT 06095

or to such addresses as MassDEP, EPA or Coordinator for the Settling Parties, respectively, may each identify in writing, from time to time, to Owner for such written emergency response notifications;

- C. limits the actual disturbance involved in such excavation to the minimum reasonably necessary to adequately respond to the emergency;
- D. implements all measures necessary to limit actual or potential risk to the public health and environment;
- E. manages and disposes of any soils, sediments, and/or groundwater removed in connection with such excavation in accordance with Paragraph 14 ("Materials Management and Sampling Protocol") of the Work Protocols;
- F. reinstates the Cover, if applicable, in accordance with Paragraph 15 ("Cover and Clean Corridors Protocol") of the Work Protocols;
- G. engages an Independent Professional to oversee implementation of the activities in subparagraphs 6.C through 6.F;
- H. no later than thirty (30) days following the date of the emergency, submits an emergency excavation report to MassDEP and EPA prepared by an Independent Professional documenting that the excavation activity conducted as part of the emergency response was conducted in compliance with this Paragraph ("Emergency Excavation"). The emergency excavation report must contain, at a minimum, the following:
 - i. the name and address of the Owner, the hazardous waste professional and, if different, the person that conducted the emergency response;
 - ii. a detailed description of the nature of the emergency, the emergency response and the time frame within which it occurred;
 - iii. the address where the emergency response took place, and a map illustrating the location of the emergency response;

Industri-Plex Superfund Site Notice of Activity and Use Limitation Page 18 of 24 Property Address: 100 Atlantic Avenue (Tax Lot 10-01-07) Woburn, MA 01801
Plan of Restricted Areas Lot IC - 31

- iv. all monitoring data, sampling analytical results, disposal location(s), and soil and groundwater volume estimates, if applicable, obtained, used and/or developed in connection with the emergency response. If the emergency response involved the disposal of Contaminated Soil or Contaminated Groundwater off of the Site, then a copy of the documentation evidencing the disposal facility's acceptance of the media and all other transport manifest documentation; and
- v. the written opinion of an Independent Professional stating that all of the requirements of subparagraphs 6.D, 6.E., and 6.F., above, if applicable, have been satisfied.
- 7. Proposed Changes in Activities and Uses; Amendments. Pursuant to 310 CMR 40.0111(8)(c), the Owner must notify and obtain approval from EPA and MassDEP of any proposed change in activities and uses at the Property that is not provided for in this Notice. Pursuant to 310 CMR 40.0111(8)(d), the Owner must obtain EPA and MassDEP approval of any Amendment or Termination of this Notice. All EPA and MassDEP approvals of any Amendment or Termination of this Notice must be in writing and be recorded and/or registered with the appropriate Registry(ies) of Deeds and/or Land Registration Office(s) to be effective.

8. Notices; Changes of Address.

- A. General. Any notice, delivery or other communication under this Notice, including those notices made pursuant to subparagraph 8.B., inclusive, unless otherwise provided in this instrument, must be in writing and sent by reliable overnight delivery service, delivered in hand or mailed by postage-paid registered or certified mail, return receipt requested. Upon instruction from MassDEP or EPA, a duplicate or electronic copy shall be included with any submittal. All such notices or other communications will be deemed given, if by overnight delivery service, on the first business day following deposit with such delivery service; if by hand, on the date of the receipt evidencing the hand delivery thereof; or, if by registered or certified mail, three (3) days after deposit in the United States mails; provided that notice of change of address will be deemed effective only upon receipt.
- B. <u>MassDEP and EPA</u>. Whenever, under the terms of this instrument, written notice is required to be given or a document is required to be sent to (i) MassDEP and/or (ii) EPA, as the case may be, it shall be directed to <u>both</u> MassDEP and EPA, to the individuals at the addresses specified below, or as otherwise directed in writing by MassDEP and/or EPA, respectively.

As to MassDEP:

Department of Environmental Protection Bureau of Waste Site Cleanup One Winter Street, 3rd Floor Industri-Plex Superfund Site Notice of Activity and Use Limitation Page 19 of 24 Property Address: 100 Atlantic Avenue (Tax Lot 10-01-07) Woburn, MA 01801
Plan of Restricted Areas Lot IC - 31

Boston, MA 02108

Attention: Industri-Plex Superfund Site Project Manager

As to EPA:

EPA Remedial Project Manager Industri-Plex Superfund Site, Woburn, Massachusetts United States Environmental Protection Agency, Region I 5 Post Office Square, Suite 100 (MC 07-4) Boston, MA 02109-3912

and to:

EPA Enforcement Counsel
Industri-Plex Superfund Site
United States Environmental Protection Agency, Region I
5 Post Office Square, Suite 100 (MC 04-3)
Boston, MA 02109-3912

C. <u>Settlers</u>. Whenever, under the terms of this instrument, written notice is required to be given or a document is required to be sent to Settlers, it shall be directed to the designated recipient for notice to the Settlers ("Coordinator for Settling Parties") at the address specified below, or as otherwise designated in writing by Settlers:

Mr. Todd Majer c/o de maximis, inc. 200 Day Hill Road Suite 200 Windsor, CT 06095

D. <u>Owner</u>. Whenever, under the terms of this instrument, written notice is required to be given or a document is required to be sent to Owner, it shall be directed to the individual at the address specified below:

Salvatore Amico, as Trustee of RTC Realty Trust c/o Massachusetts Port Authority One Harborside Drive, Suite 200S East Boston, Massachusetts 02128

E. <u>Changes of Address</u>. Owner must notify MassDEP, EPA, and Settlers of any change of the mailing address specified above. Any party giving such notice must do so in writing, within thirty (30) days of such change in address. Such notice will be

Industri-Plex Superfund Site Notice of Activity and Use Limitation Page 20 of 24 Property Address: 100 Atlantic Avenue (Tax Lot 10-01-07) Woburn, MA 01801
Plan of Restricted Areas Lot IC - 31

effective upon receipt, unless such notice provides for a later effective date (e.g., in the case of advance notice).

9. Violations.

- i. The activities, uses and/or exposures upon which this Notice is based must not change at any time to (a) cause risks that are not protective of human health or the environment, pursuant to the criteria set forth in the NCP at 40 CFR 300.430(e)(2)(i), (b) interfere with the Remedy, or (c) cause a significant risk of harm to health, safety, public welfare, or the environment pursuant to Chapter 21E and the MCP.
- ii. Compliance with the terms and conditions of this Notice is subject to enforcement pursuant to Chapter 21E, the MCP, M.G.L. c. 21A, § 16 and 310 CMR 5.00 and CERCLA and the NCP. Such enforcement may include, without limitation, enforcement with respect to (a) any activities or uses that may occur that are described in Paragraph 4 of this Notice as being inconsistent with the Remedy, (b) any failure to undertake any obligations and conditions described in Paragraph 5 of this Notice as being necessary to maintain the Remedy, and (c) any other failure to maintain the Remedy or Permanent Solution resulting from a failure to act consistently with this Notice.
- 10. <u>Incorporation Into Deeds, Mortgages, Leases, and Instruments of Transfer</u>. This Notice shall be incorporated either in full or by reference into all future deeds, easements, mortgages, leases, licenses, occupancy agreements or any other instrument of transfer, whereby an interest in and/or a right to use the Property or a portion thereof is conveyed in accordance with 310 CMR 40.1074(5).
- 11. <u>Reservation of Rights</u>. This instrument shall not limit or otherwise affect the right of EPA and/or MassDEP to obtain access to, or restrict the use of, the Property pursuant to CERCLA, Chapter 21E, or any other applicable statute or regulation.

This instrument shall not release the Owner or any other party from liability for releases of oil or hazardous substances or materials, nor shall this instrument excuse the Owner or any other party from complying with CERCLA, Chapter 21E, or any other applicable federal, state or local laws, regulations, or ordinances or by-laws.

Owner hereby authorizes and consents to the filing and recordation and/or registration of this Notice, said Notice to become effective when recorded and/or registered with the appropriate Registry(ies) of Deeds and/or Land Registration Office(s).

1901607

Industri-Plex Superfund Site Notice of Activity and Use Limitation Page 21 of 2524

Property Address: 100 Atlantic Avenue (Tax Lot 10-01-07) Woburn, MA 01801 Plan of Restricted Areas Lot IC - 31

WITNESS the execution hereof under seal this ______ day of Quguet_____, 2021.

Salvatore Amico, as Trustee of RTC Realty Trust

1901607

Industri-Plex Superfund Site Notice of Activity and Use Limitation Page 22 of 28 24 Property Address: 100 Atlantic Avenue (Tax Lot 10-01-07) Woburn, MA 01801 Plan of Restricted Areas Lot IC – 31

COMMONWEALTH OF MASSACHUSETTS

Ruffolk, ss

Organo 31, 2021

On this <u>Ast</u> day of <u>luguet</u>, 2021, before me, the undersigned notary public, personally appeared Salvatore Amico, proved to me through satisfactory evidence of identification, which were <u>plustual knowledge</u>, to be the person whose name is signed on the preceding or attached document, and acknowledged to me that he signed it voluntarily for its stated purpose as Trustee of RTC Realty Trust.

(official signature and seal of notary)

ELEFTHERIA N. CHRONAS
Notary Public
COMMONWEALTH OF MASSACHUSETTS
My Commission Expires
April 6, 2023

Industri-Plex Superfund Site Notice of Activity and Use Limitation Page 23 of 24 Property Address: 100 Atlantic Avenue (Tax Lot 10-01-07)

Woburn, MA 01801

Plan of Restricted Areas Lot IC - 31

In accordance with CERCLA, 42 U.S.C. § 9601, et seq., and the National Contingency Plan, the United States Environmental Protection Agency, Region I, hereby approves this Notice of

Activity and Use Limitation.

Date: / (/ (8

Karen McGuire, Director, Enforcement and

Compliance Assurance Division for

Bryan Olson, Director, Superfund and Emergency

Management Division, U.S. Environmental

Protection Agency, Region I

In accordance with M.G.L. c. 21E, § 6, and the Massachusetts Contingency Plan (310 CMR 40.0000), the Department of Environmental Protection hereby approves this Notice of Activity and Use Limitation (as to form only).

Date: 11 15

Paul W. Loske

Assistant Commissioner of the Bureau of Waste Site Cleanup

Department of Environmental Protection

1901607

Industri-Plex Superfund Site Notice of Activity and Use Limitation Page 24 of 24 Property Address: 100 Atlantic Avenue (Tax Lot 10-01-07) Woburn, MA 01801 Plan of Restricted Areas Lot IC – 31

List of Exhibits:

Exhibit A: Definitions

Exhibit B: Legal Description of the Property

Exhibit C: Photo-Reduced Copy of Plan of Restricted Areas

Exhibit D: Legal Description of the Restricted Areas

Exhibit E: Monsanto and ICI NAUL Use Request and Consent Letter Exhibit F: EPA and MassDEP NAUL Use Approval and Consent Letter

Exhibit G: Owner NAUL Use Consent

Exhibit H: IC Design Statement Exhibit I: Work Protocols

Exhibit J: Cover Inspection Plan [for Class C and Class D Land only]

Exhibit K: Evidence of Authority

Return to:

Mr. Todd Majer de maximis, inc. 200 Day Hill Road Suite 200 Windsor, CT 06095

1901607

Industri-Plex Superfund Site Notice of Activity and Use Limitation Property Address: 100 Atlantic Avenue (Tax Lot 10-01-07) Woburn, MA 01801 Plan of Restricted Areas Lot IC - 31

EXHIBIT A

DEFINITIONS

Industri-Plex Superfund Site Notice of Activity and Use Limitation Exhibit A Page 1 of 5 Property Address: 100 Atlantic Avenue (Tax Lot 10-01-07) Woburn, MA 01801 Plan of Restricted Areas Lot IC – 31

EXHIBIT A

Definitions

The following terms shall have the meanings set forth, below:

- A. "As Built Records" shall mean the engineering drawings and other records, as amended, which depict the location and details of Clean Corridors and/or that portion of the Remedy situated within the Property as constructed, or otherwise designated, a copy of which is on file at the Document Repository.
- B. "Business Day" shall mean a calendar day, exclusive of those calendar days which fall on a Saturday, Sunday or federal holiday.
- C. "Class A Land" shall mean that portion of the Property, if any, identified as Class A Land on the Plan of Restricted Areas; a legal description thereof by metes and bounds being set forth in Exhibit D ("Legal Description of the Restricted Areas"). Class A Land may contain soil contamination above levels considered safe for unrestricted activity and use (i.e., residential, day care and schools), and Contaminated Groundwater.
- D. "Class B Land" shall mean that portion of the Property, if any, identified as Class B Land on the Plan of Restricted Areas; a legal description thereof by metes and bounds being set forth in Exhibit D ("Legal Description of the Restricted Areas"). Class B Land may contain Contaminated Soil and Contaminated Groundwater.
- E. "Class C Land" shall mean that portion of the Property, if any, identified as Class C Land on the Plan of Restricted Areas; a legal description thereof by metes and bounds being set forth in Exhibit D ("Legal Description of the Restricted Areas"). Class C Land contains Contaminated Soil and Cover, and may contain Contaminated Groundwater.
- F. "Class D Land" shall mean that portion of the Property, if any, identified as Class D Land on the Plan of Restricted Areas; a legal description thereof by metes and bounds being set forth in Exhibit D ("Legal Description of the Restricted Areas"). Class D Land contains Contaminated Soil and Cover, and may contain Contaminated Groundwater. Class D Land also comprises the East, West, East-Central and South Hide Piles, as shown on the As Built Records; and the location of which are generally depicted on the Plan of Restricted Areas.
- G. "Clean Corridors" shall mean all soil or other material, bounded below and to the sides by geotextile or other material as shown on the As Built Records, and bounded above by those portions of the Property, if any, referred to as Clean Corridors on the Plan of Restricted Areas. Clean Corridors are situated within Class B Land and are constructed so as to clearly delineate their boundaries. Generally, Clean Corridors provide an area which does not contain Contaminated Soil, where work may be performed, usually related to utilities or other infrastructure that require frequent access for maintenance.

1901607

Industri-Plex Superfund Site Notice of Activity and Use Limitation Exhibit A Page 2 of 5 Property Address: 100 Atlantic Avenue (Tax Lot 10-01-07) Woburn, MA 01801 Plan of Restricted Areas Lot IC - 31

- H. "Contaminated Groundwater" shall mean any groundwater within the Site contaminated with arsenic, chromium, lead, benzene, toluene, ammonia, naphthalene or other hazardous materials and/or substances exceeding applicable local, State and/or Federal standards.
- I. "Contaminated Soil" shall mean soil, sediment, fill or other earthen material within the Site containing arsenic at or above a concentration of three hundred (300) parts per million; lead at or above a concentration of six hundred (600) parts per million; chromium at or above a concentration of one thousand (1,000) parts per million; animal hides, or their constituents, from which emanate odors; and/or other hazardous materials and/or substances exceeding applicable local, State and/or Federal standards.
 - J. "Cover" shall mean Engineered Cover and Equivalent Cover, collectively.
- K. "Cover Certification Report" shall mean a report prepared for the Property containing such information as is necessary to document the completion of the Cover situated on the Property, as amended, including the As Built Records, as applicable, and/or other construction and survey plans, and quality assurance and control documentation, a copy of which is on file at the Document Repository.
- L. "Cover Inspection Plan" shall mean the plan set forth in Exhibit J ("Cover Inspection Plan"), attached hereto and made a part hereof.
- M. "Day" or "Days" shall mean a calendar day or days, except where expressly otherwise provided.
- N. "Defect in the Remedy" shall mean any lack, insufficiency or imperfection in the design or construction of the Remedy, excluding Equivalent Cover, under conditions and use for which the Remedy was designed (but for such lack, insufficiency or imperfection), which results in or may result in a Remedy Failure.
- O. "Document Repository" shall mean the records center located at the Woburn Public Library, at 45 Pleasant Street in Woburn, MA, and the EPA Records Center, located at US EPA New England at 5 Post Office Square Suite 100 in Boston, MA, established for the Site pursuant to the ROD and/or Consent Decree. The Document Repository contains documents, drawings, reports, data, specifications and other pertinent detailed information pertaining to the Remedy, the Consent Decree, and related documents.
- P. "Effective Date" shall mean the date of Recordation and/or Registration of this Activity and Use Limitation, as the case may be.
- Q. "Engineered Cover" shall mean all physical barriers situated in, on, or under those portions of the Property, if any, referred to as Engineered Cover on the Plan of Restricted Areas. Engineered Cover was designed and constructed by the Industri-Plex Site Remedial Trust as part of the response activities at the Site to prevent exposure to Contaminated Soil on Class C Land and Class D Land, as shown on the original As Built Records, or as shown

Industri-Plex Superfund Site
Notice of Activity and Use Limitation
Exhibit A
Page 3 of 5

Property Address: 100 Atlantic Avenue (Tax Lot 10-01-07) Woburn, MA 01801 Plan of Restricted Areas Lot IC – 31

on approved permanent modifications to those As Built Records. Engineered Cover may be comprised of one or more of the following materials: geotextile, geomembrane, soil, gravel, bituminous concrete and/or asphalt.

- R. "Equivalent Cover" shall mean all physical barriers preventing exposure to underlying soil, sediment, fill or other earthen material within the Site, situated in, on, or under those portions of the Property, if any, referred to as Equivalent Cover on the Plan of Restricted Areas. Equivalent Cover, although not designed as part of the Engineered Cover, functions to prevent exposure to Contaminated Soil on Class C Land and Class D Land, as shown on the original As Built Records, or as shown on approved permanent modifications to those As Built Records. Equivalent Cover may be comprised of one or more of the following ground covering structures or features, or portions of such structures or features: buildings; foundations; slabs; paved driveways, walkways, parking lots and/or roads; or other such ground covering structures or features.
- S. "Hazardous Substances" shall mean any substance defined as a "hazardous substance," "pollutant" or "contaminant" under CERCLA; a "hazardous waste" under Section 1004(5) of the Solid Waste Disposal Act, as amended, 42 U.S.C. §6903; a "hazardous material" under Section 2 of Chapter 21E; and/or animal hides, or their constituents, from which emanate odors.
- T. "Independent Professional" shall mean a person who is a licensed Hazardous Waste Site Cleanup Professional, pursuant to M. G. L. c. 21A and 309 C. M. R. §§ 1.0 to 8.0 (a "Licensed Site Professional" or "LSP"), and either (i) is also a Professional Engineer (P.E., Civil), licensed by the Massachusetts Board of Registration of Professional Engineers and Professional Land Surveyors, pursuant to M. G. L. c.112 §§ 81D to 81T and implementing regulations; or (ii) is acting, as necessary, in reliance on such a Professional Engineer (P.E., Civil) and other professionals, as needed. In addition, an Independent Professional shall be familiar with the requirements of this Notice of Activity and Use Limitation, including its exhibits.
- U. "Normal Maintenance" shall mean any and all activities a landowner would routinely need to perform in order to keep his or her property in good condition and repair, exclusive of repair of damage to the geotextile or geomembrane portion of the Engineered Cover. For purposes of this instrument, Normal Maintenance may include, without limitation, activities such as lawn cutting, watering and reseeding; repair of erosion and filling in ruts; bituminous or concrete pavement and asphalt seal coating, bituminous or concrete pavement and asphalt stripe painting, overlaying bituminous or concrete pavement and asphalt, sealing cracks and filling potholes; maintaining and repairing interior building sumps, sump pumps and drainage systems; maintaining and repairing building foundations; removal of unwanted vegetation; removal of debris and accumulated soil and sediment from drainage areas and structures (e.g., culverts, channels, basins).

Industri-Plex Superfund Site Notice of Activity and Use Limitation Exhibit A Page 4 of 5 Property Address: 100 Atlantic Avenue (Tax Lot 10-01-07) Woburn, MA 01801 Plan of Restricted Areas Lot IC - 31

- V. "Permanent Cover Modification" shall mean a permanent change to the Cover, such that the Cover has been altered from that depicted in the As Built Records, the Cover Certification Report and/or on the Plan of Restricted Areas.
- W. "Plan of Restricted Areas" shall mean the plan consisting of 9 sheets, entitled "Plan of Restricted Areas (Locus & Survey Control Network) prepared for: (now or formerly) RTC Realty Trust, Lot IC-31, Woburn, Massachusetts", prepared by Fieldstone Land Consultants, PLLC, dated March 9, 2020, and recorded in the Middlesex South Registry of Deeds as Plan No. Surveyed locations of the Restricted Areas and certain other features of the Remedy, including without limitation any Engineered Cover or Equivalent Cover, situated on the Property.
- X. "Qualified Professional" shall mean a professional with no less than five (5) years of experience in the field of hazardous waste site assessment and remediation, including experience in hazardous waste management, construction methods and terminology, and preparation and interpretation of remediation and construction plans and documents. In addition, such professional shall be familiar with the requirements of this Notice of Activity and Use Limitation, including its exhibits. A Qualified Professional may be, but is not necessarily required to be, an Independent Professional.
- Y. "Recorded and/or Registered" and its various conjugations shall mean, as to unregistered land, recorded with the appropriate registry of deeds; and as to registered land, filed with the appropriate land registration office; each conjugated as appropriate.
- Z. "Remedy" shall mean the Cover and remediated, restored, and/or created wetlands, all as depicted (i) in the Cover Certification Report and/or on the Plan of Restricted Areas to the extent that each such element of the Remedy is situated on the Property and (ii) in any such similar cover certification reports and/or on any such similar plans of restricted areas prepared or recorded, respectively, with respect to any and all other properties at the Site, pursuant to the Consent Decree; and/or any other activity, including any resultant structures, required by the Consent Decree; as originally performed or subsequently modified in accordance with the Consent Decree and, as applicable, this instrument.
- AA. "Remedy Failure" shall mean any condition at the Property which (i) prevents the Cover from fulfilling its ground-covering function and exposes potentially Contaminated Soil, including without limitation (a) potholes and other structural damage to pavement, concrete, hardtop, cement, foundations or other such types of Cover; and (b) washouts and other significant Cover deterioration or damage; and/or (ii) prevents any portion of the Remedy from fulfilling its intended function.
- BB. "Restricted Areas" snall mean, collectively, those portions of the Property bounded and described in Exhibit D ("Legal Description of the Restricted Areas"), attached hereto and made a part hereof. The Restricted Areas encompass all portions of the Property subject to this Notice of Activity and Use Limitation, and are shown on the Plan of Restricted Areas.

Industri-Plex Superfund Site Notice of Activity and Use Limitation Exhibit A Page 5 of 5 Property Address: 100 Atlantic Avenue (Tax Lot 10-01-07) Woburn, MA 01801 Plan of Restricted Areas Lot IC - 31

- CC. "Settlers" shall mean Settlers as defined in Section III, Paragraph Z of the Consent Decree, at page 11, and their successors and assigns; provided, however, that for purposes of this definition, Settlers shall exclude the Mark Phillip Trust.
- DD. "Site" shall mean Site as defined in Section III, Paragraph AA of the Consent Decree, at pages 11-12.
- EE. "Work Protocols" or "Protocols" shall mean the procedures, practices and standards set forth in Exhibit I ("Work Protocols").

Industri-Plex Superfund Site
Notice of Activity and Use Limitation
Exhibit B

Property Address: 100 Atlantic Avenue (Tax Lot 10-01-07) Woburn, MA 01801 Plan of Restricted Areas Lot IC – 31

EXHIBIT B

LEGAL DESCRIPTION OF THE PROPERTY

Industri-Plex Superfund Site Notice of Activity and Use Limitation Exhibit B Page 1 of 4 Property Address: 100 Atlantic Avenue (Tax Lot 10-01-07) Woburn, MA 01801 Plan of Restricted Areas Lot IC – 31

EXHIBIT B

Legal Description of the Property (Lot IC-31)

Five certain parcels of land situated in Woburn, in the County of Middlesex and the Commonwealth of Massachusetts, bounded and described as follows:

Parcel One (Lot 56 on Land Court Plan 7312Y)

The land designated as Lot 56 as shown on a plan entitled "Subdivision Plan of Land in Woburn," dated October 21, 1996, prepared by the Massport Survey Unit, and filed with the Land Court as Land Court Plan 7312Y.

Said parcel is also described as that certain parcel of land, together with the improvements thereon, in Woburn, Middlesex County, Massachusetts, described as follows:

Beginning at the southeasterly corner of the herein described lot at a point on the northwesterly sideline of Atlantic Avenue; thence by Atlantic Avenue

- 1. S 64° 01' 54" W 125.00 feet to a point at the common corner of Lot 56 and Lot 55; thence by Lot 55
- 2. N 25° 58' 06" W 28.20 feet to a point, and
- 3. S 64° 01' 54" W 465.21 feet to a point at land now or formerly of the Boston and Maine Railroad; thence by the now or former Boston and Maine Railroad
- 4. N 25° 17' 10" W 273.17 feet to a point, and
- 5. N 84° 13' 40" W 9.63 feet to a point, and
- 6. N 25° 17' 10" W 1529.44 feet to a point of curve at the easterly sideline of New Boston Street; thence by New Boston Street
- 7. Northeasterly by a curve to the left having a radius of 149.75 feet a distance of 9.67 feet to a point at Lot 57; thence by Lot 57
- 8. S 25° 17' 10" E 326.77 feet to a point, and
- 9. N 64° 42' 50" E 300.41 feet to a point at Lot 54; thence by Lot 54
- 10. S 39° 56' 46" 292.09 feet to a point of curve, and
- 11. Southeasterly by a curve to the left having a radius of 309.06 feet a distance of 322.53 feet to a point, and
- 12. S 25° 17' 10" E 1004.90 feet to the point of beginning.

Parcel Two (Lot 65 on Land Court Plan 7312-1)

Industri-Plex Superfund Site Notice of Activity and Use Limitation Exhibit B Page 2 of 4

Property Address: 100 Atlantic Avenue (Tax Lot 10-01-07) Woburn, MA 01801 Plan of Restricted Areas Lot IC - 31

The land designated as Lot 65 as shown on a plan entitled "Subdivision Plan of Land in Woburn," dated October 21, 1996, prepared by the Massport Survey Unit, and filed with the Land Court as Land Court Plan 7312-1.

Said parcel is also described as that certain parcel of land, together with the improvements thereon, in Woburn, Middlesex County, Massachusetts, described as follows:

Beginning at the northwesterly corner of the herein described Lot at a point at the southeasterly line of land now or formerly of the Boston and Maine Railroad and at the southwesterly corner of Lot 56; thence by Lot 56

- 1. N 64° 01' 54" E 465.21 feet to a point, and
- 2. S 25° 58' 06" E 28.20 feet to a point of curve at the northwesterly sideline of Atlantic Avenue; thence by Atlantic Avenue
- 3. Southerly, southeasterly, and northeasterly by a curve to the left having a radius of 55.00 feet a distance of 228.86 feet to a point of reverse curve, and
- 4. Northeasterly by a curve to the right having a radius of 50.00 feet a distance of 50.97 feet to a point of tangent, and
- 5. N 64° 01' 54" E 34.84 feet to a point at Lot 66; thence by Lot 66
- 6. S 25° 17' 10" E 274.02 feet to a point, and
- 7. S 64° 42' 50" W 254.00 feet to a point, and
- 8. S 25° 17 10" E 136.00 feet, and
- 9. S 64° 42 50" W 18.00 feet to a point, and
- 10. S 25° 17 10" E 25.00 feet to a point, and
- 11. S 64° 42' 50" W 101.32 feet to a point, and
- 12. N 68° 47' 56" W 24.82 feet to a point, and
- 13. S 64° 42' 50" W 47.98 feet to a point, and
- 14. S 24° 42' 50' W 33.92 feet to a point at Lot 16; thence by Lot 16
- 15. N 63° 52' 55" W 79.64 feet to a point of curve, and
- 16. Northwesterly by a curve to the right having a radius of 350.00 feet a distance of 235.77 feet to a point at land now or formerly of the Boston and Maine Railroad; thence by the now or former Boston and Maine Railroad
- 17. N 25° 17' 10" W 239.41 feet to the point of beginning.

Parcel Three (Lot 61 on Land Court Plan 7312Z)

The land designated as Lot 61 as shown on a plan entitled "Subdivision Plan of Land in Woburn," dated October 21, 1996, prepared by the Massport Survey Unit, and filed with the Land Court as Land Court Plan 7312Z.

Said parcel is also described as that certain parcel of land, together with the improvements thereon, in Woburn, Middlesex County, Massachusetts, described as follows:

Industri-Plex Superfund Site Notice of Activity and Use Limitation Exhibit B Page 3 of 4 Property Address: 100 Atlantic Avenue (Tax Lot 10-01-07) Woburn, MA 01801 Plan of Restricted Areas Lot IC – 31

Beginning at the northeasterly corner of the herein described lot at a point at the common corner of Lot 59; thence by Lot 59

- 1. S 15° 45' 44" E 94.64 feet to a point of curve, and
- 2. Westerly by a curve to the left having a radius of 50.00 feet a distance of 78.54 feet to a point of tangent, and
- 3. S 74° 14' 16" W 39.62 feet to a point at Lot 64; thence by Lot 64
- 4. S 89° 00' 00" W 368.99 feet to a point of curve, and
- 5. Westerly by a curve to the left having a radius of 1467.00 feet a distance of 468.85 feet to a point of compound curve, and
- 6. Southwesterly by a curve to the left having a radius of 194.00 feet a distance of 237.63 feet to a point, and
- 7. S 74° 14' 16" W 14.62 feet to a point of curve; thence continuing by Lot 56
- 8. Northwesterly by a curve to the right having a radius of 309.06 feet a distance of 309.28 feet to a point of curve at Lot 58; thence by Lot 58
- 9. Easterly by a curve to the right having a radius of 183.00 feet a distance of 160.31 feet to a point of reverse curve, and
- 10. Easterly by a curve to the left having a radius of 117.00 feet a distance of 45.07 feet to a point of tangent, and
- 11. S 84° 17' 16" E 14.09 feet to a point of curve, and
- 12. Northeasterly by a curve to the left having a radius of 11.00 feet a distance of 13.47 feet to a point of tangent, and
- 13. N 25° 34' 34" E 51.12 feet to a point of curve, and
- 14. Northeasterly by a curve to the right having a radius of 260.00 feet a distance of 204.71 feet to a point of compound curve, and
- 15. Easterly by a curve to the right having a radius of 1533.00 feet a distance of 489.94 feet to a point of tangent, and
- 16. N 89° 00' 00" E 444.28 feet to the point of beginning.

Parcel Four (Lot 62 on Land Court Plan 7312Z)

The land designated as Lot 62 as shown on a plan entitled "Subdivision Plan of Land in Woburn," dated October 21, 1996, prepared by the Massport Survey Unit, and filed with the Land Court as Land Court Plan 7312Z.

Said parcel is also described as that certain parcel of land, together with the improvements thereon, in Woburn, Middlesex County, Massachusetts, described as follows:

Beginning at the northwesterly corner of the herein described lot at a point at the common corner of Lot 58; thence by Lot 58

Industri-Plex Superfund Site Notice of Activity and Use Limitation Exhibit B Page 4 of 4 Property Address: 100 Atlantic Avenue (Tax Lot 10-01-07) Woburn, MA 01801 Plan of Restricted Areas Lot IC - 31

- 1. N 64° 42' 50" E 74.10 feet to a point, and
- 2. S 25° 15' 02" E 282.58 feet to a point at Lot 56; thence by Lot 56
- 3. N 39° 56' 46" W 292.09 feet to the point of beginning.

Parcel Five (Lot 63 on Land Court Plan 7312Z)

The land designated as Lot 63 as shown on a plan entitled "Subdivision Plan of Land in Woburn," dated October 21, 1996, prepared by the Massport Survey Unit, and filed with the Land Court as Land Court Plan 7312Z.

Said parcel is also described as that certain parcel of land, together with the improvements thereon, in Woburn, Middlesex County, Massachusetts, described as follows:

Beginning at the northeasterly corner of the herein described lot at the common corner of Lot 60 (Atlantic Avenue); thence by Lot 60

- 1. S 25° 58' 06" E 60.00 feet to a point on the northeasterly line of Lot 55; thence by Lot 55
- 2. S 64° 01' 54" W 34.84 feet to a point of curve, and
- 3. Southwesterly by a curve to the left having a radius of 50.00 feet a distance of 50.97 feet to a point of reverse curve; thence continuing by Lot 55 and by Lot 56
- 4. Southwesterly, westerly, and northeasterly by a curve to the right having a radius of 55.00 feet a distance of 228.86 feet to a point of tangent; thence by Lot 56
- 5. N 64° 01' 54" E 125.00 feet to the point of beginning.

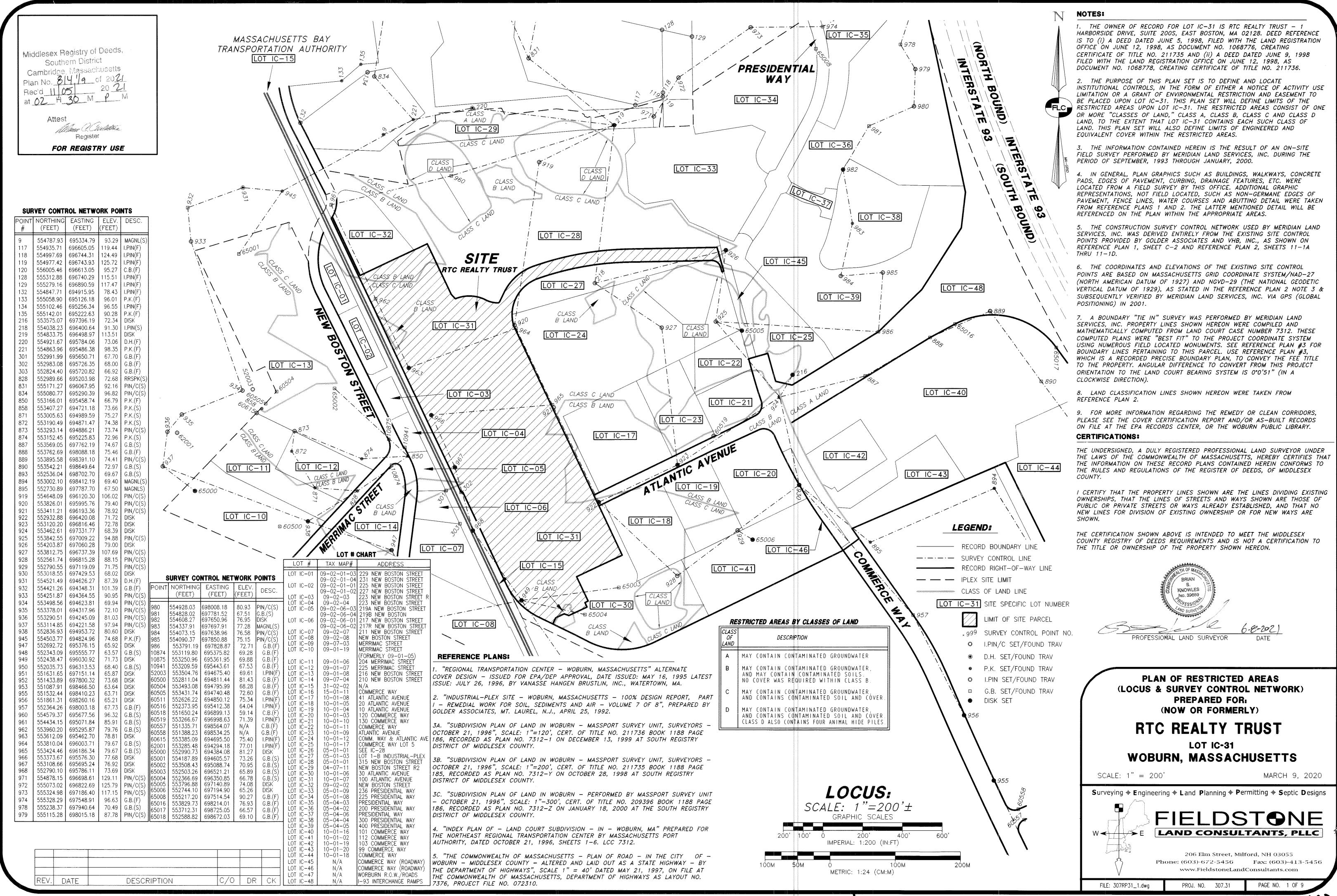
Said parcels are also shown as Lot IC-31 on a plan entitled "Plan of Restricted Areas (Locus & Survey Control Network) prepared for: (now or formerly) RTC Realty Trust, Lot IC-31, Woburn, Massachusetts", prepared by Fieldstone Land Consultants, PLLC, dated March 9, 2020, and recorded in Middlesex South Registry of Deeds as Plan No. **814** of 2021.

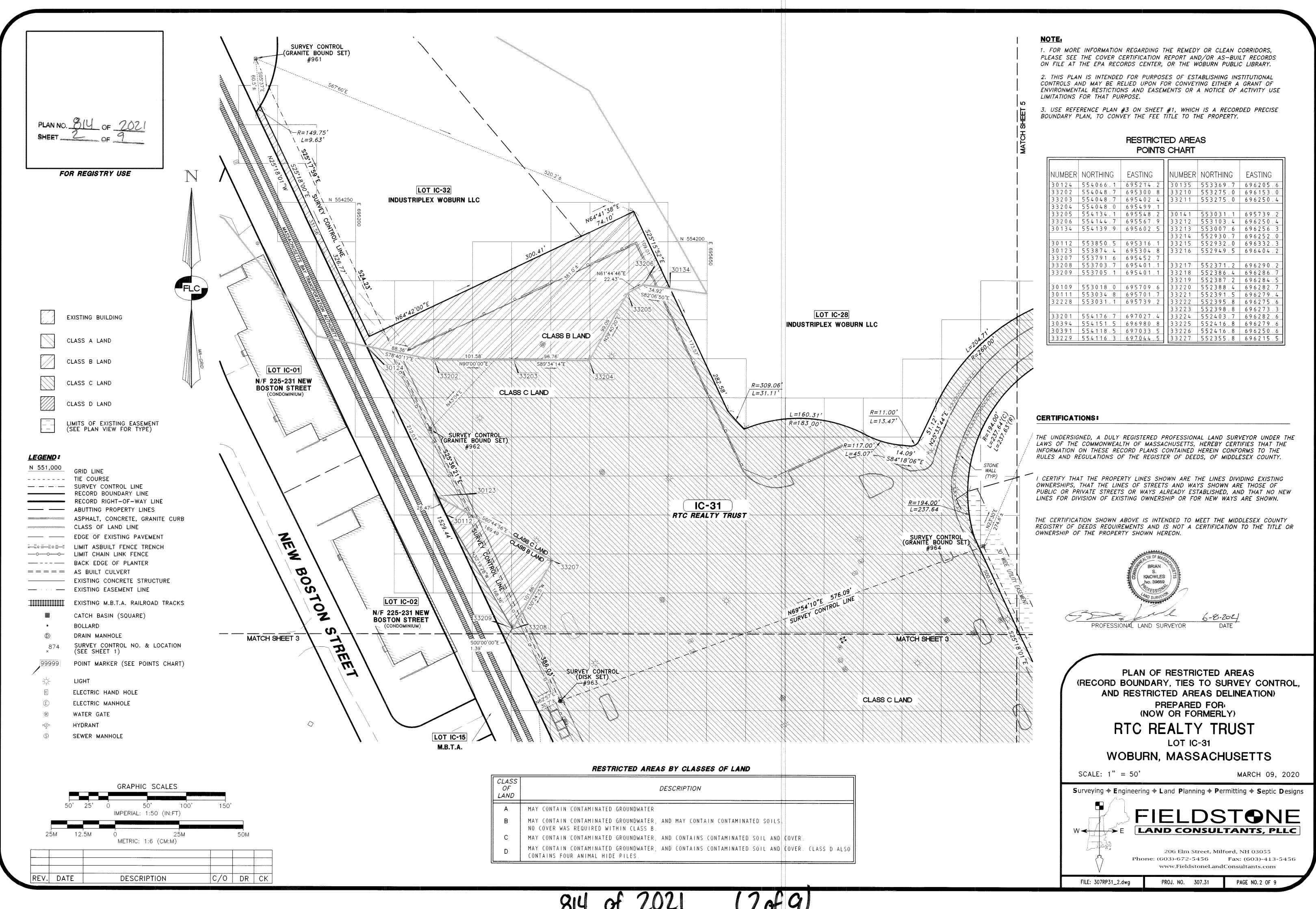
For title reference, see deed from Monsanto Company and Stauffer Management Company, dated June 5, 1998, and filed with the Land Registration Office of the Middlesex South Registry of Deeds on June 12, 1998 as Document No. 1068776, creating Certificate of Title No. 211735, and deed from Resources for Responsible Site Management, Inc., Trustee for Industri-Plex Site Interim Custodial Trust, dated June 9, 1998, and filed with the Land Registration Office on June 12, 1998 as Document No. 1068778, creating Certificate of Title No. 211736.

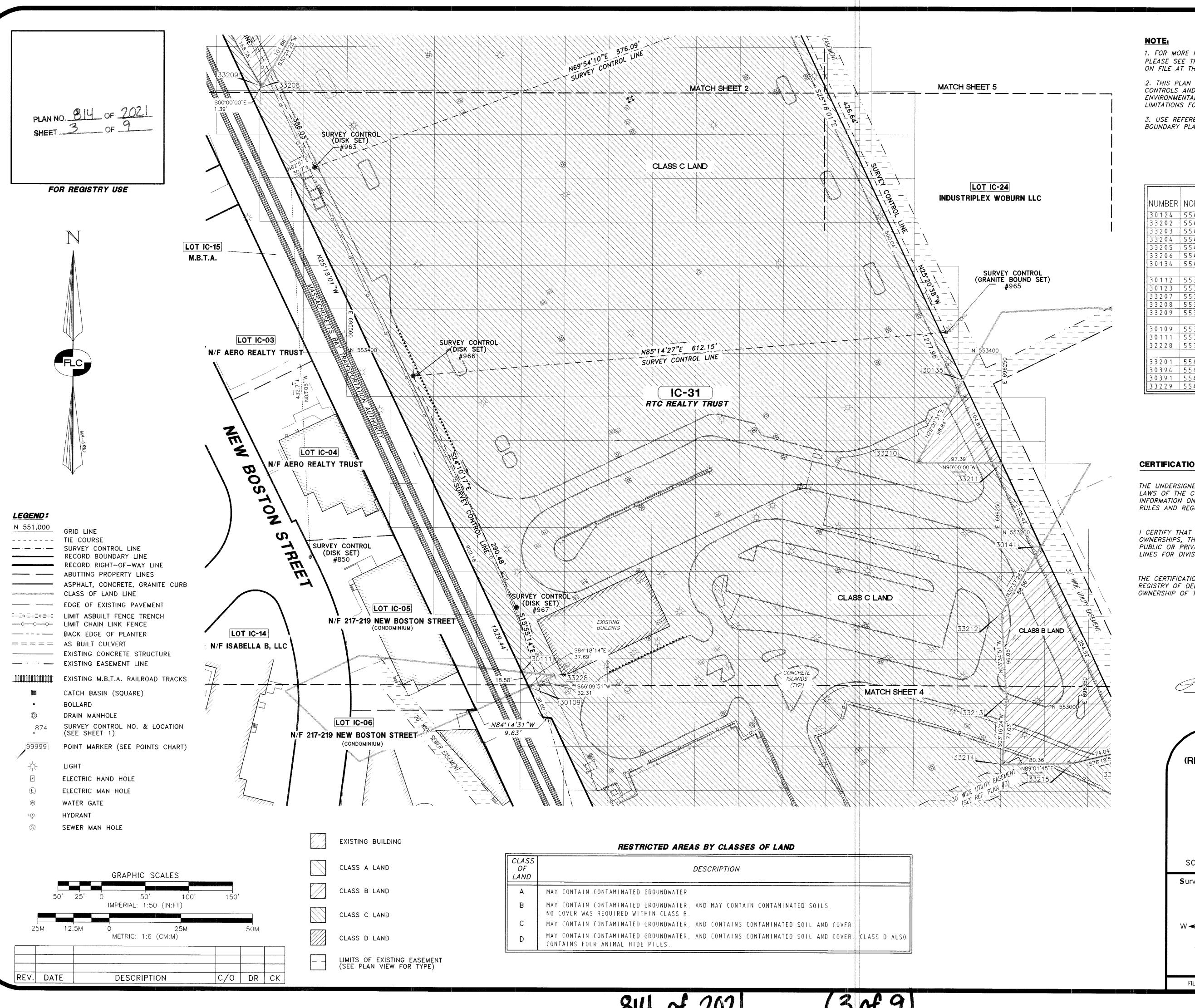
Industri-Plex Superfund Site Notice of Activity and Use Limitation Exhibit C Property Address: 100 Atlantic Avenue (Tax Lot 10-01-07) Woburn, MA 01801 Plan of Restricted Areas Lot IC – 31

EXHIBIT C

PHOTO-REDUCED COPY OF THE PLAN OF RESTRICTED AREAS







1. FOR MORE INFORMATION REGARDING THE REMEDY OR CLEAN CORRIDORS, PLEASE SEE THE COVER CERTIFICATION REPORT AND/OR AS-BUILT RECORDS ON FILE AT THE EPA RECORDS CENTER, OR THE WOBURN PUBLIC LIBRARY.

2. THIS PLAN IS INTENDED FOR PURPOSES OF ESTABLISHING INSTITUTIONAL CONTROLS AND MAY BE RELIED UPON FOR CONVEYING EITHER A GRANT OF ENVIRONMENTAL RESTICTIONS AND EASEMENTS OR A NOTICE OF ACTIVITY USE LIMITATIONS FOR THAT PURPOSE.

3. USE REFERENCE PLAN #3 ON SHEET #1, WHICH IS A RECORDED PRECISE BOUNDARY PLAN, TO CONVEY THE FEE TITLE TO THE PROPERTY.

RESTRICTED AREAS POINTS CHART


		//			
NUMBER	NORTHING	EASTING	NUMBER	NORTHING	EASTING
30124	554066.1	695214.2	30135	553369.7	696205.6
33202	554048.7	695300.8	33210	553275.0	696153.0
33203	554048.7	695402.4	33211	553275.0	696250.4
33204	554048.0	695499.1			
33205	554134.1	695548.2	30141	553031.1	695739.2
33206	554144.7	695567.9	33212	553103.4	696250.4
30134	554139.9	695602.5	33213	553007.6	696256.3
			33214	552930.7	696252.0
30112	553850.5	695316.1	3 3 2 1 5	552932.0	696332.3
30123	553874,4	695304.8	33216	552949.5	696404.2
33207	553791.6	695452.7			
33208	553703.7	695401.1	33217	552371.2	696290.2
33209	553705.1	695401.1	33218	552386.4	696286.7
			33219	552387.2	696284.5
30109	553018.0	695709.6	33220	552388.4	696282.7
30111	553034.8	695701.7	33221	552391.5	696279.4
32228	553031.1	695739.2	33222	552395.8	696275.6
			33223	552398.8	696273.3
33201	554176.7	697027.4	33224	552403.7	696282.6
30394	554151.5	696980.8	33225	552416.8	696279.6
30391	554118.5	697033.5	33226	552416.8	696250.6
33229	554116.3	697044.5	33227	552355.8	696215.5

CERTIFICATIONS:

THE UNDERSIGNED, A DULY REGISTERED PROFESSIONAL LAND SURVEYOR UNDER THE LAWS OF THE COMMONWEALTH OF MASSACHUSETTS, HEREBY CERTIFIES THAT THE INFORMATION ON THESE RECORD PLANS CONTAINED HEREIN CONFORMS TO THE RULES AND REGULATIONS OF THE REGISTER OF DEEDS, OF MIDDLESEX COUNTY.

I CERTIFY THAT THE PROPERTY LINES SHOWN ARE THE LINES DIVIDING EXISTING OWNERSHIPS, THAT THE LINES OF STREETS AND WAYS SHOWN ARE THOSE OF PUBLIC OR PRIVATE STREETS OR WAYS ALREADY ESTABLISHED, AND THAT NO NEW LINES FOR DIVISION OF EXISTING OWNERSHIP OR FOR NEW WAYS ARE SHOWN.

THE CERTIFICATION SHOWN ABOVE IS INTENDED TO MEET THE MIDDLESEX COUNTY REGISTRY OF DEEDS REQUIREMENTS AND IS NOT A CERTIFICATION TO THE TITLE OR OWNERSHIP OF THE PROPERTY SHOWN HEREON.



PROFESSIONAL LAND SURVEYOR

6-8-202

PLAN OF RESTRICTED AREAS (RECORD BOUNDARY, TIES TO SURVEY CONTROL, AND RESTRICTED AREAS DELINEATION) PREPARED FOR:

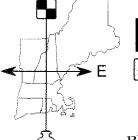
(NOW OR FORMERLY) RTC REALTY TRUST

LOT IC-31 WOBURN, MASSACHUSETTS

SCALE: 1" = 50'

MARCH 09, 2020

Surveying Φ Engineering Φ Land Planning Φ Permitting Φ Septic Designs

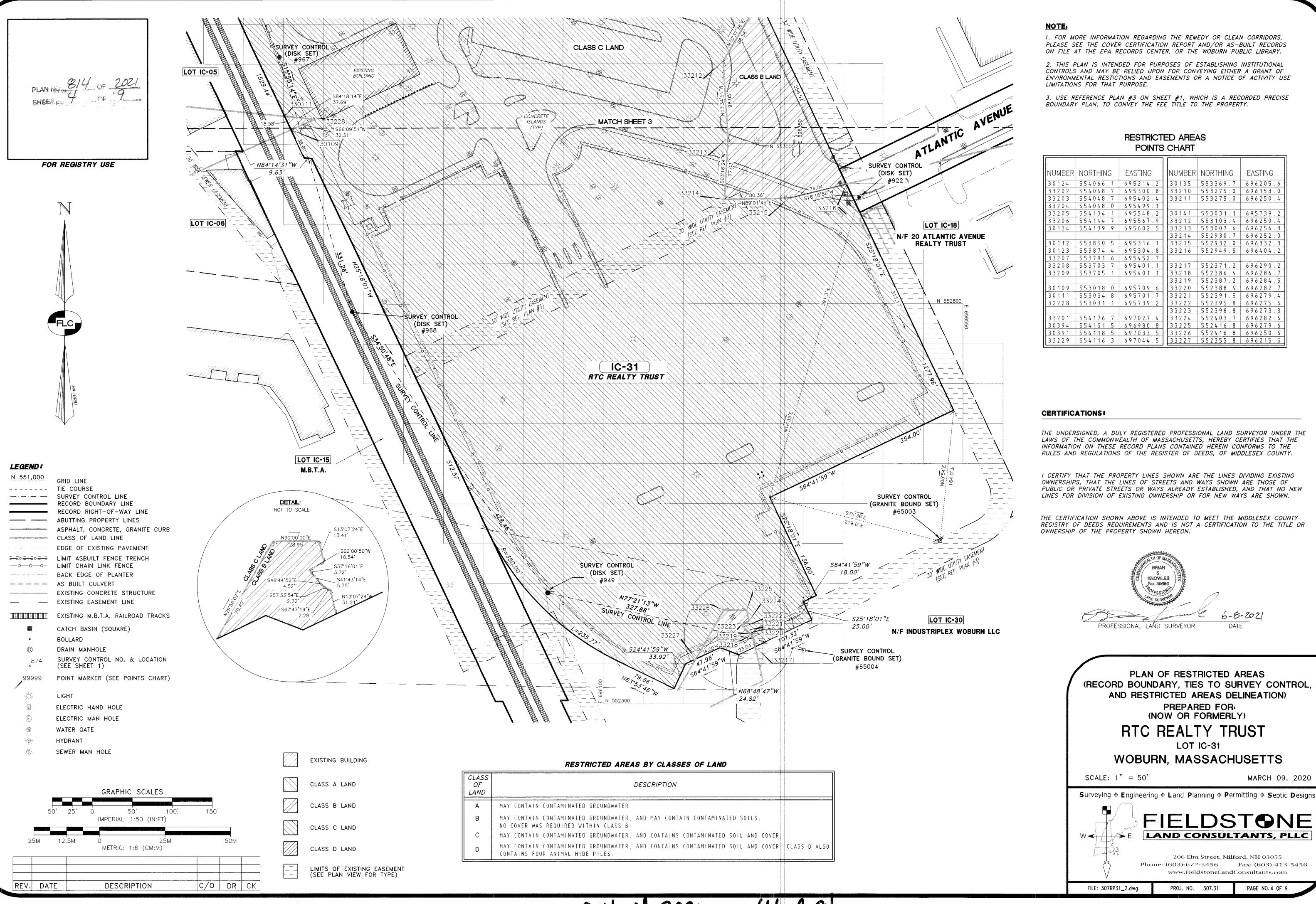


FIELDSTONE LAND CONSULTANTS, PLLC

206 Elm Street, Milford, NH 03055 Phone: (603)-672-5456 Fax: (603)-413-5456 www.FieldstoneLandConsultants.com

FILE: 307RP31_2.dwg PROJ. NO. 307.31

PAGE NO.3 OF 9



1. FOR MORE INFORMATION REGARDING THE REMEDY OR CLEAN CORRIDORS, PLEASE SEE THE COVER CERTIFICATION REPORT AND/OR AS-BUILT RECORDS ON FILE AT THE EPA RECORDS CENTER, OR THE WOBURN PUBLIC LIBRARY.

2. THIS PLAN IS INTENDED FOR PURPOSES OF ESTABLISHING INSTITUTIONAL CONTROLS AND MAY BE RELIED UPON FOR CONVEYING EITHER A GRANT OF ENVIRONMENTAL RESTICTIONS AND EASEMENTS OR A NOTICE OF ACTIVITY USE LIMITATIONS FOR THAT PURPOSE.

3. USE REFERENCE PLAN #3 ON SHEET #1, WHICH IS A RECORDED PRECISE BOUNDARY PLAN, TO CONVEY THE FEE TITLE TO THE PROPERTY.

RESTRICTED AREAS POINTS CHART


NUMBER	NORTHING	EASTING	NUMBER	NORTHING	EASTING
30124	554066.1	695214.2	30135	553369.7	696205.6
33202	554048.7	695300.8	33210	553275.0	696153.0
33203	554048.7	695402.4	3 3 2 1 1	553275.0	696250.4
33204	554048.0	695499.1			
33205	554134.1	695548.2	30141	553031.1	695739.2
33206	554144.7	695567.9	33212	553103.4	696250.4
30134	554139.9	695602.5	33213	553007.6	696256.3
			33214	552930.7	696252.0
30112	553850.5	695316.1	33215	552932.0	696332.3
30123	553874.4	695304.8	33216	552949.5	696404.2
33207	553791.6	695452.7			
33208	553703.7	695401.1	33217	552371.2	696290.2
33209	553705.1	695401.1	33218	552386.4	696286.7
			33219	552387.2	696284.5
30109	553018.0	695709.6	33220	552388.4	696282.7
30111	553034.8	695701.7	33221	552391.5	696279.4
32228	553031.1	695739.2	33222	552395.8	696275.6
,			33223	552398.8	696273.3
33201	554176.7	697027.4	33224	552403.7	696282.6
30394	554151.5	696980.8	33225	552416.8	696279.6
30391	554118.5	697033.5	33226	552416.8	696250.6
33229	554116.3	697044.5	33227	552355.8	696215.5

CERTIFICATIONS:

THE UNDERSIGNED, A DULY REGISTERED PROFESSIONAL LAND SURVEYOR UNDER THE LAWS OF THE COMMONWEALTH OF MASSACHUSETTS, HEREBY CERTIFIES THAT THE INFORMATION ON THESE RECORD PLANS CONTAINED HEREIN CONFORMS TO THE RULES AND REGULATIONS OF THE REGISTER OF DEEDS, OF MIDDLESEX COUNTY.

I CERTIFY THAT THE PROPERTY LINES SHOWN ARE THE LINES DIVIDING EXISTING OWNERSHIPS, THAT THE LINES OF STREETS AND WAYS SHOWN ARE THOSE OF PUBLIC OR PRIVATE STREETS OR WAYS ALREADY ESTABLISHED, AND THAT NO NEW LINES FOR DIVISION OF EXISTING OWNERSHIP OR FOR NEW WAYS ARE SHOWN.

THE CERTIFICATION SHOWN ABOVE IS INTENDED TO MEET THE MIDDLESEX COUNTY REGISTRY OF DEEDS REQUIREMENTS AND IS NOT A CERTIFICATION TO THE TITLE OR OWNERSHIP OF THE PROPERTY SHOWN HEREON.



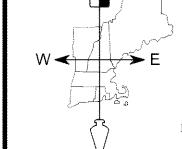
PLAN OF RESTRICTED AREAS (RECORD BOUNDARY, TIES TO SURVEY CONTROL, AND RESTRICTED AREAS DELINEATION) PREPARED FOR: (NOW OR FORMERLY)

RTC REALTY TRUST LOT IC-31

WOBURN, MASSACHUSETTS

SCALE: 1" = 50'

MARCH 09, 2020

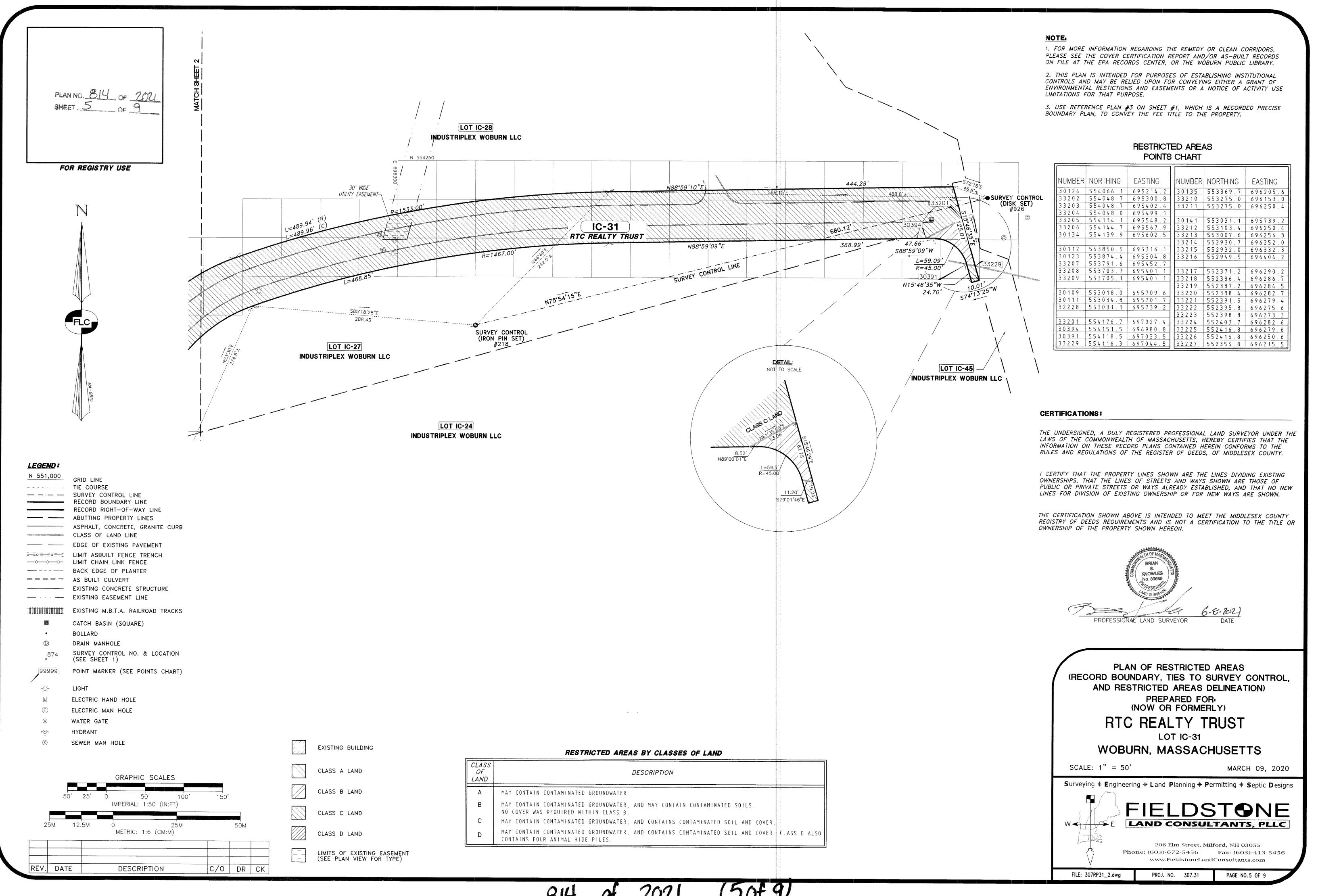


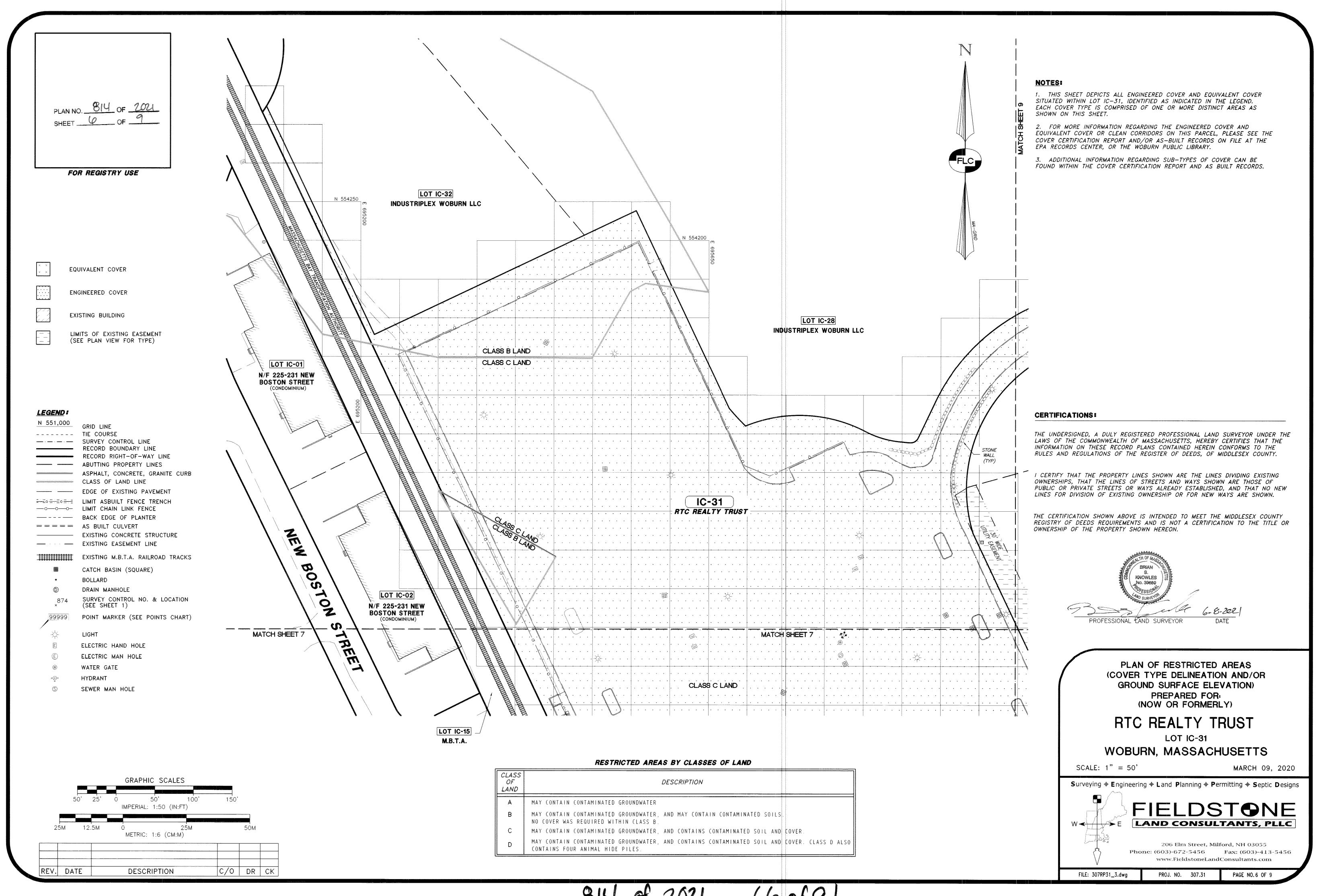
FIELDSTONE LAND CONSULTANTS, PLLC

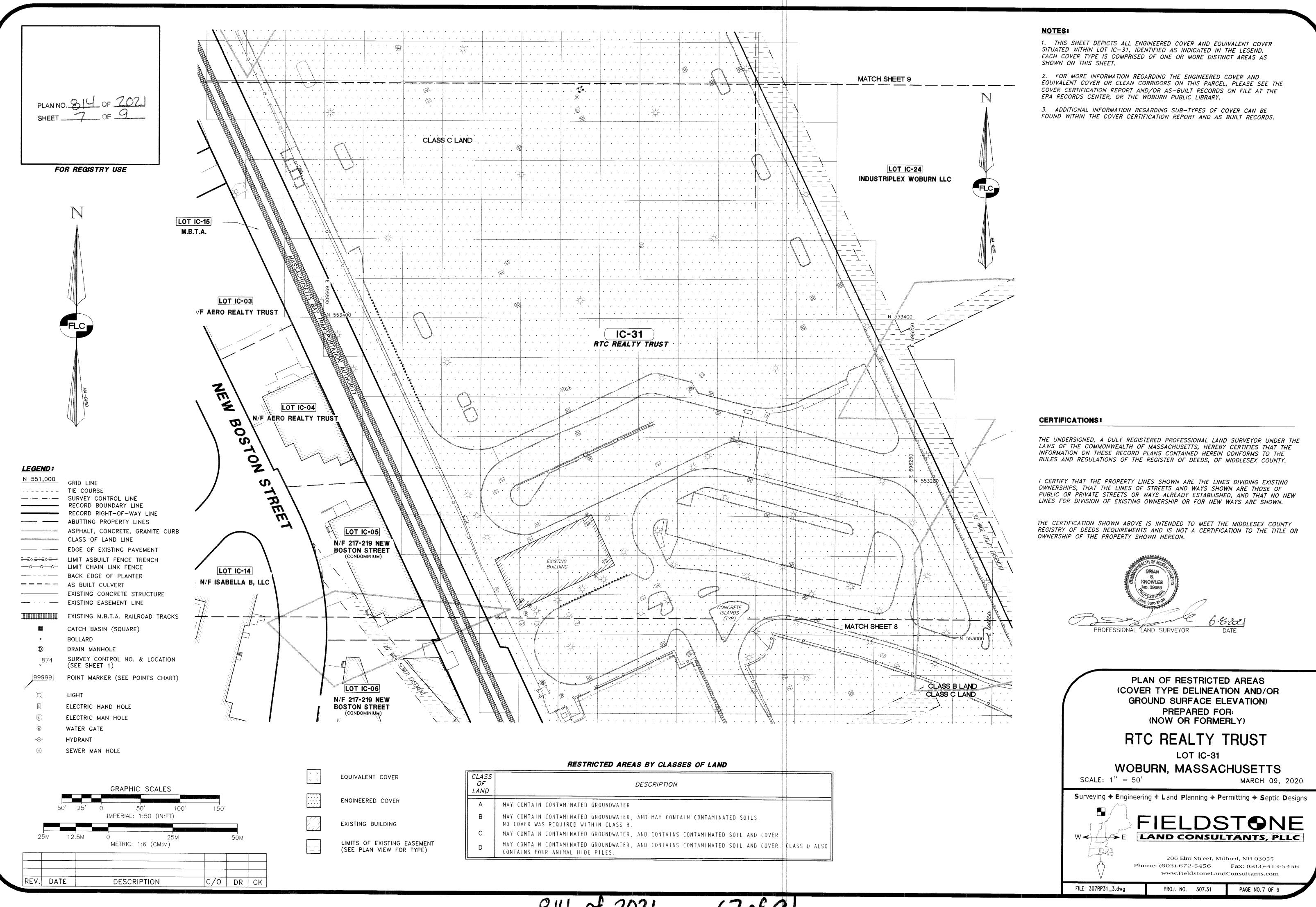
206 Elm Street, Milford, NH 03055 Phone: (603)-672-5456 Fax: (603)-413-5456 www.FieldstoneLandConsultants.com

FILE: 307RP31_2.dwg

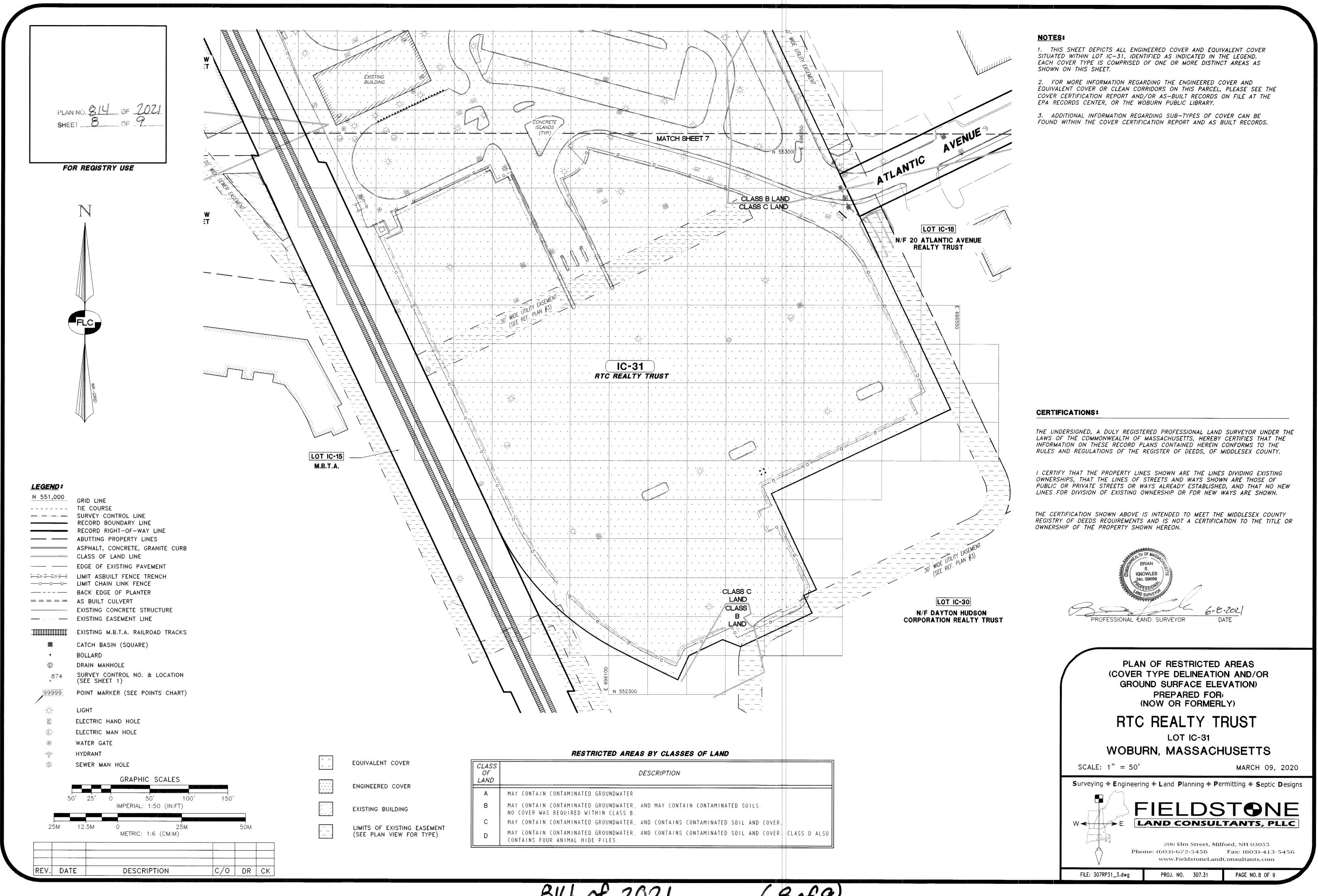
PROJ. NO. 307.31 PAGE NO.4 OF 9



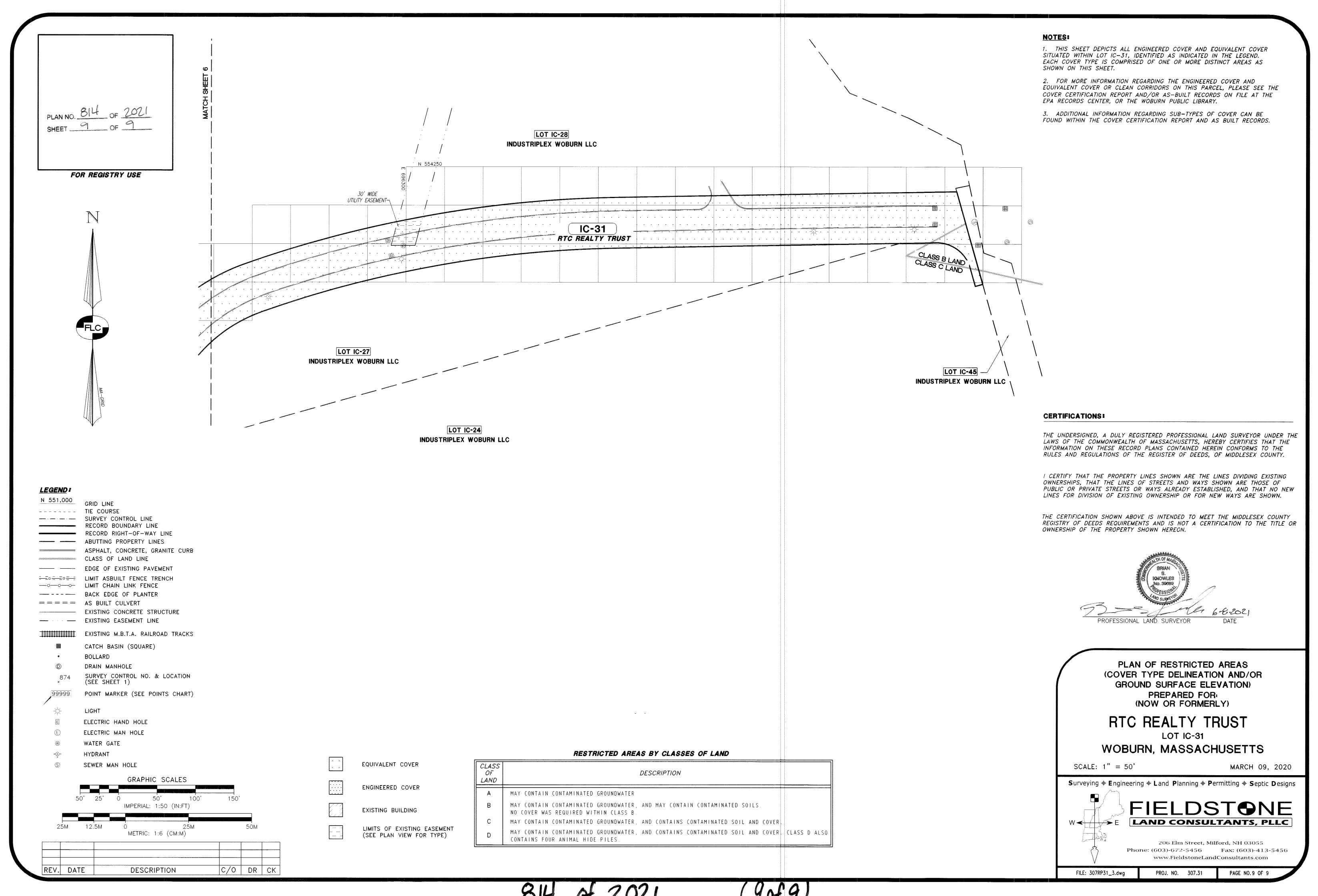




814 of 2021 (7 of 9



814 of 2021



Industri-Plex Superfund Site
Notice of Activity and Use Limitation
Exhibit D

Property Address: 100 Atlantic Avenue (Tax Lot 10-01-07) Woburn, MA 01801 Plan of Restricted Areas Lot IC - 31

EXHIBIT D

LEGAL DESCRIPTION OF THE RESTRICTED AREAS

Property Address: 100 Atlantic Avenue (Tax Lot 10-01-07) Woburn, MA 01801 Plan of Restricted Areas Lot IC – 31

EXHIBIT D

Legal Description of Restricted Areas Located within Lot IC-31

Class "B" Land consists of the following described seven areas, area one being:

Land of RTC Realty Trust Woburn, Massachusetts

Beginning at the northwesterly corner of land of RTC Realty Trust (Lot IC-31) at a point on the common line of land of Massachusetts Bay Transportation Authority (Lot IC-15) and on the southeasterly sideline of New Boston Street, thence by New Boston Street

- 1. Northeasterly by a curve to the left having a radius of 149.75 feet a distance of 9.63 feet to a point at the common corner of land of Industriplex Woburn LLC (Lot IC-32), thence by Lot IC-32
- 2. S 25° 18' 00" E 326.77 feet to a point, and
- 3. N 64° 42' 00" E 300.41 feet to a point at the common corner of land of Industriplex Woburn LLC (Lot IC-28), thence by Lot IC-28
- 4. N 64° 41' 38" E 74.10 feet to a point, and
- 5. S 25° 15' 52" E 109.01 feet to a point, thence into IC-31
- 6. N 82° 06' 50" W 34.92 feet to a point, and
- 7. S 61° 44' 46" W 22.43 feet to a point, and
- 8. $S 29^{\circ} 40' 20" W 99.09$ feet to a point, and
- 9. N 89° 34' 14" W 96.76 feet to a point, and
- 10. S 90° 00' 00" W 101.58 feet to a point, and
- 11. N 78° 40 17" W 88.36 feet to a point on the common line of land of Massachusetts Bay Transportation Authority (Lot IC-15), thence by Lot IC-15
- 12. N 25° 18' 01" W 331.56 feet to the point of beginning.

Also shown on page 2 of 9 of a plan consisting of nine (9) sheets, entitled "Plan of Restricted Areas (Locus & Survey Control Network) prepared for: (now or formerly) RTC Realty Trust, Lot IC-31, Woburn, Massachusetts", prepared by Fieldstone Land Consultants, PLLC, dated March 9,

Industri-Plex Superfund Site Notice of Activity and Use Limitation Exhibit D Page 2 of 9 Property Address: 100 Atlantic Avenue (Tax Lot 10-01-07) Woburn, MA 01801
Plan of Restricted Areas Lot IC - 31

2020, and recorded in the Middlesex South District Registry of Deeds as Plan No. 2021 (the "Plan of Restricted Areas").

And area two being:

Land of RTC Realty Trust Woburn, Massachusetts

Beginning at a point on the common line of land of RTC Realty Trust (Lot IC-31) and land of Massachusetts Bay Transportation Authority (Lot IC-15), said point being 543.59 feet along said common line, consisting of a 212.03 foot segment and a 331.56 foot segment, from the northwesterly corner of Lot IC-31, thence into Lot IC-31

- 1. $S60^{\circ} 44' 56'' E 169.49$ feet to a point, and
- 2. S 30° 24' 25" W 101.86 feet to a point, and
- 3. N $00^{\circ} 00' 00'' W 1.39$ feet to a point, and
- 4. N 30° 19' 28" W 168.36 feet to a point on the common line of Lot IC-31 and Lot IC-15, thence by Lot IC-15
- 5. N 25° 18' 01" W 26.47 feet to the point of beginning.

Also shown on said Plan of Restricted Areas page 2 of 9.

And area three being:

Land of RTC Realty Trust Woburn, Massachusetts

Beginning at a point on the common line of land of RTC Realty Trust (Lot IC-31) and land of Massachusetts Bay Transportation Authority (Lot IC-15), said point being 1472.24 feet along said common line, consisting of a 902.18 foot segment, a 26.47 foot segment, a 212.03 foot segment, and a 331.56 foot segment, from the northwesterly corner of Lot IC-31, thence into Lot IC-31

- 1. S 84° 18' 14" E 37.69 feet to a point, and
- 2. S 66° 09' 51" W 32.31 feet to a point on the common line of Lot IC-31 and Lot IC-15, thence by Lot IC-15
- 3. N 25° 18' 01" W 18.58 feet to the point of beginning.

Industri-Plex Superfund Site Notice of Activity and Use Limitation Exhibit D Page 3 of 9 Property Address: 100 Atlantic Avenue (Tax Lot 10-01-07) Woburn, MA 01801 Plan of Restricted Areas Lot IC - 31

Also shown on said Plan of Restricted Areas page 3 of 9.

And area four being:

Land of RTC Realty Trust Woburn, Massachusetts

Beginning at a point on the common corner of land of RTC Realty Trust (Lot IC-31) and land (now or formerly) of Industriplex Woburn LLC (Lot IC-30), thence by Lot IC-30

- 1. N 68° 48' 47" W 24.82 feet to a point, and
- 2. S 64° 41' 59 W 34.00 feet to a point, thence into Lot IC-31
- 3. N 29° 56' 02" E 70.40 feet to a point, and
- 4. N 90° 00' 00" E 28.95 feet to a point, and
- 5. S 13° 07' 24" E 13.41 feet to a point, and
- 6. S 62° 00' 50" W 10.54 feet to a point, and
- 7. S 37° 16' 01" E 3.72 feet to a point, and
- 8. S $41^{\circ} 43' 14'' E 5.75$ feet to a point, and
- 9. S $46^{\circ} 44'$ 52" E 4.52 feet to a point, and
- 10. S 57° 33' 54" E 2.22 feet to a point, and
- 11. S 67° 47' 19" E 2.28 feet to a point, and
- 12. S 13° 07' 24" E-31.21 feet to a point on the common line of Lot IC-31 and Lot IC-30, thence by Lot IC-30
- 13. S 64° 41' 59" 23.04 feet to the point of beginning.

Also shown on said Plan of Restrictive Areas page 4 of 9.

Industri-Plex Superfund Site Notice of Activity and Use Limitation Exhibit D Page 4 of 9 Property Address: 100 Atlantic Avenue (Tax Lot 10-01-07) Woburn, MA 01801 Plan of Restricted Areas Lot IC - 31

And area five being:

Land of RTC Realty Trust Woburn, Massachusetts

Beginning at a point on the common line of land of RTC Realty Trust (Lot IC-31) and the westerly sideline of Atlantic Avenue, said point being N 25° 18' 01" W – 313.17 feet from the southeasterly corner of Lot IC-31, thence into Lot IC-31

- 1. S 76° 18' 56° W 74.04 feet to a point, and
- 2. S 89° 01' 45" W 80.36 feet to a point, and
- 3. N 03° 16' 24" E 77.03 feet to a point, and
- 4. N $03^{\circ} 34' 51'' W 96.05$ feet to a point, and
- 5. N30° 37' 26" E 88.56 feet to a point on the common line of land Lot IC-31 and land of Industriplex Woburn LLC (Lot IC-24), thence by Lot IC-24 and the westerly sideline of Atlantic Avenue
- 6. S 25° 18' 01" E -254.52 feet to the point of beginning.

Also shown on said Plan of Restricted Areas pages 3 and 4 of 9.

And area six being:

Land of RTC Realty Trust Woburn, Massachusetts

Beginning at a point on the common line cf land of RTC Realty Trust (Lot IC-31) and land of Industriplex Woburn LLC (Lot IC-24), said point being N 25° 18' 01W – 777.92 feet, consisting of a segment of 104.81 feet, a segment of 105.42 feet, a segment of 254.52 feet, and a segment of 313.17 feet, from the southeasterly corner of Lot IC-31, thence by Lot IC-24

- 1. S 25° 18' 01" E 104.81 feet to a point, thence into Lot IC-31
- 2. N 90° 00' 00" W 97.39 feet to a point, and
- 3. N 29° 00' 31" E 98.84 feet to the point of beginning.

Also shown on said Plan of Restricted Areas page 3 of 9.

Property Address: 100 Atlantic Avenue (Tax Lot 10-01-07) Woburn, MA 01801 Plan of Restricted Areas Lot IC - 31

And area seven being:

Beginning at a point on the common line of land of RTC Realty Trust (Lot IC-31) and land of Industriplex Woburn LLC (Lot IC-45), said point being S15° 46' 35" E – 43.02 feet from the northeasterly corner of Lot IC-31, thence by Lot IC-45

- 1. S15° 46' 35" E 62.75 feet to a point, thence into Lot IC-31
- 2. N 79° 01' 46" W 11.20 feet to a point on the common line of Lot IC-31 and land of Industriplex Woburn LLC (Lot IC-24), thence by Lot IC-24
- 3. N 15° 46' 35" W 0.42 feet to a point of curve, and
- 4. Northwesterly by a curve to the left having a radius of 45.00 feet a distance of 59.09 feet to a point of tangent, and
- 5. S88° 59° 09" W 8.52 feet to a point, thence into Lot IC-31
- 6. N 61° 35' 55" E 53.06 feet to the point of beginning.

Also shown on said Plan of Restricted Areas page 5 of 9.

Class "C" Land consists of the following described two areas, area one being:

Land of RTC Realty Trust Woburn, Massachusetts

Beginning at a point on the common line of land of RTC Realty Trust (Lot IC-31) and land of Massachusetts Bay Transportation Authority (Lot IC-15), said point being S 25° 18' 01" E – 331.56 feet along said common line from the northwesterly corner of Lot IC-31, thence into Lot IC-31

- 1. S 78° 40' 17" E 88.36 feet to point, and
- 2. N 90° 00' 00" E 101.58 feet to a point, and
- 3. S 89 $^{\circ}$ 34' 14" E 96.76 feet to a point, and
- 4. N 29° 40' 20" E 99.09 feet to a point, and
- 5. $N61^{\circ} 44' 46'' E 22.43$ feet to a point, and

Industri-Plex Superfund Site Notice of Activity and Use Limitation Exhibit D Page 6 of 9 Property Address: 100 Atlantic Avenue (Tax Lot 10-01-07) Woburn, MA 01801 Plan of Restricted Areas Lot IC – 31

- 6. S 82° 06' 50"E 34.92 feet to a point on the common line of Lot IC-31 and land of Industriplex Woburn LLC (Lot IC-28), thence by Lot IC-28
- 7. S 25° 15' 52" E 173.57 feet to a point of curve, and
- 8. Southeasterly by a curve to the left having a radius of 309.06 feet a distance of 31.11 feet to a point of curve, and
- 9. Easterly by a curve to the right having a radius of 183.00 feet a distance of 160.31 feet to a point of curve, and
- 10. Easterly by a curve to the left having a radius of 117.00 feet a distance of 45.07 feet to a point of tangent, and
- 11. S 84° 18' 06" E 14.09 feet to a point of curve, and
- 12. Northeasterly by a curve to the left having a radius of 11.00 feet a distance of 13.47 feet to a point of tangent, and
- 13. N 25° 33' 44" E 51.12 feet to a point of curve, and
- 14. Northeasterly by a curve to the right having a radius of 260.00 feet a distance of 204.71 feet to a point of curve, and
- 15. Easterly by a curve to the right having a radius of 1533.00 feet a distance of 489.96 (C) feet to a point of tangent, and
- 16. N 88° 59' 10" E 444.28 feet to the northeasterly corner of Lot IC-31 on the common line of land of Industriplex Woburn LLC (Lot IC-45), thence by Lot IC-45
- 17. S 15° 46' 35" E 43.02 feet to a point, thence into Lot IC-31
- 18. S 61° 35' 55" W 53.06 feet to a point on the common line of Lot IC-31 and land of Industriplex Woburn LLC (Lot IC-24), thence by Lot IC-24 and other land of Industriplex Woburn LLC (Lot IC-27)
- 19. S 88° 59' 09" W 408.13 feet to a point of curve, and
- 20. Westerly by a curve to the left having a radius of 1467.00 feet a distance of 468.85 feet to a point of curve, and
- 21. Southwesterly by a curve to the left having a radius of 194.00 feet a distance of 237.64 (C) feet to a point, and
- 22. S 25° 18' 01" E 500.04 feet to a point, thence into Lot IC-31

- 23. S 29° 00' 31" W 98.84 feet, and
- 24. S 90° 00' 00" E 97.39 feet to a point on the common line of Lot IC-31 and Lot IC-24, thence by Lot IC-24
- 25. S 25° 18' 01" E 105.42 feet to a point, thence into Lot IC-31
- 26. S 30° 37' 26" W 88.56 feet to a point, and
- 27. S $03^{\circ} 34' 51'' E 96.05$ feet to a point, and
- 28. S 03° 16' 24'' W 77.03 feet to a point, and
- 29. N 89° 01' 45" E 80.36 feet to a point, and
- 30. N 76° 18' 56" E 74.04 feet to a point on the common line of Lot IC-31 and the westerly sideline of Atlantic Avenue, thence by Atlantic Avenue and land (now or formerly) of Industriplex Woburn LLC (Lot IC-30)
- 31. S 25° 18' 01" E 313.17 feet to a point, and
- 32. S 64° 41' 59" W 254.00 feet to a point, and
- 33. S25° 18' 01" E 136.00 feet to a point, and
- 34. S 64° 41' 59" W 18.00 feet to a point, and
- 35. S 25° 18' 01" W -25.00 feet to a point, and
- 36. S 64° 41' 59" W 78.28 feet to a point, thence into Lot IC-31
- 37. N 13° 07' 24" W 31.21 feet to a point, and
- 38. N 67° 47' 19" W 2.28 feet to a point, and
- 39. N 57° 33' 54" W 2.22 feet to a point, and
- 40. N 46° 44' 52" W 4.52 feet to a point, and
- 41. N 41° 43' 14" W 5.75 feet to a point, and
- 42. N 37° 16' 01" W 3.72 feet to a point, and
- 43. N 62° 00' 50" E 10.54 feet to a point, and
- 44. N 13° 07' 24" W 13.41 feet to a point, and

Property Address: 100 Atlantic Avenue (Tax Lot 10-01-07) Woburn, MA 01801 Plan of Restricted Areas Lot IC - 31

- 45. S 90° 00' 00" W 28.95 feet to a point, and
- 46. S 29° 56' 02" W 70.40 feet to a point on the common line of Lot IC-31 and Lot IC-30, thence by Lot IC-30
- 47. S 64° 41' 59" W 13.98 feet to a point, and
- 48. S 24° 41' 59" W 33.92 feet to a point, and
- 49. N 63° 53' 46" W 79.66 feet to a point of curve, and
- 50. Northwesterly by a curve to the right having a radius of 350.00 feet a distance of 235.77 feet to a point on the common line of Lot IC-31 and Lot IC-15, thence by Lot IC-15
- 51. N 25° 18' 01" W 512.57 feet to a point. and
- 52. N 84° 14' 31" W 9.63 feet to a point, and
- 53. N 25° 18' 01" W 38.60 feet to a point, thence into Lot IC-31
- 54. N 66° 09' 51" E 32.31 feet to a point, and
- 55. N 84° 18' 14" W 37.69 feet to a point on the common line of Lot IC-31 and Lot IC-15, thence by Lot IC-15
- 56. N 25° 18' 01" W 902.18 feet to a point, thence into Lot IC-31
- 57. S 30° 19' 28" E 168.36 feet, and
- 58. S $00^{\circ} 00' 00'' E 1.39$ feet to a point, and
- 59. N 30° 24' 25" E 101.86 feet to a point, and
- 60. N 60° 44' 56" W 169.49 feet to a point on the common line of Lot IC-31 and Lot IC-15, thence by Lot IC-15
- 61. N 25° 18' 01" W 212.03 feet to the point of beginning.

Also shown on said Plan of Restricted Areas pages two (2), three (3), four (4), and five (5) of nine (9).

Industri-Plex Superfund Site
Notice of Activity and Use Limitation
Exhibit D
Page 9 of 9

Property Address: 100 Atlantic Avenue (Tax Lot 10-01-07) Woburn, MA 01801 Plan of Restricted Areas Lot IC – 31

And area two being:

Land of RTC Realty Trust Woburn, Massachusetts

Beginning at a point on the common corner of land of RTC Realty Trust (Lot IC-31) and land of Industriplex Woburn LLC (Lot IC-24), said point being S 15° 46' 35° E - 125.01 feet from the northeasterly corner of Lot IC-31, thence by Lot IC-24

- 1. S 74° 13' 25" W 10.01 feet to a point, and
- 2. N 15° 46' 35" W 24.70 feet to a point, thence into Lot IC-31
- 3. S 79° 01' 46" E 11.20 feet to a point on the common line of Lot IC-31 and land of Industriplex Woburn LLC (Lot IC-45), thence by Lot IC-45
- 4. S 15° 46' 29" E 19.24 feet to the point of beginning.

Also shown on said Plan of Restricted Areas page 5 of 9.

Industri-Plex Superfund Site Notice of Activity and Use Limitation Exhibit E Property Address: 100 Atlantic Avenue (Tax Lot 10-01-07) Woburn, MA 01801 Plan of Restricted Areas Lot IC - 31

EXHIBIT E

MONSANTO AND ICI NAUL USE REQUEST AND CONSENT LETTER



INDUSTRI-PLEX SITE

October 21, 2016

Jennifer Mc Weeney, Project Manager Department of Environmental Protection Bureau of Waste Site Cleanup One Winter Street, 6th Floor Boston, MA 02108

Joseph LeMay
Industri-Plex Site Remedial Project Manager
US EPA – New England
5 Post Office Square, Suite 100
Mail Code: OSSR07-4
Boston, MA 02109-3912

Re: Industri-plex Superfund Site, Woburn, Massachusetts; MassDEP Release Tracking Number 3-0001731 and EPA ID # MAD076580950 (the "Site"), Operable Unit 1 ("OU1") - Modification of Institutional Controls to Allow Use of NAULs

Consent Decree entered on August 24, 1989 by the United States District Court for the District of Massachusetts in the matter styled, United States of America v. Stauffer Chemical Company, et al., Civil Action No. 89-0195MC and Commonwealth of Massachusetts v. Stauffer Chemical Company, et al., Civil Action No. 89-0196-MC; and recorded at the Middlesex South Registry of Deeds in Book 19837, Page 476 (the "OU1 Consent Decree")

Monsanto and ICI NAUL Use Request and Consent Letter

Dear Ms. McWeeney and Mr. LeMay:

On behalf of Stauffer Chemical Company, Stauffer Management Company, ICI American Holdings, Inc., and their respective successors and assigns ("ICI"), and Monsanto Company and its successors and assigns ("Monsanto"), the Industri-Plex Site Remedial Trust ("ISRT") makes the following request. Namely, the ISRT requests that the Massachusetts Department of Environmental Protection ("MassDEP") and the United States Environmental Protection Agency ("EPA") (together, MassDEP and EPA are referred to herein as the "Agencies") issue a joint letter approving the use of Notices of Activity and Use Limitation ("NAULs") as an alternate form of Institutional Controls at OU1 properties at the Site where a Grant of Environmental Restriction and Easement ("GERE") would otherwise be required pursuant the OU1 Consent Decree.

The NAULs would be substantially in the form of the attached Site-specific model

NAUL. and the use of a NAUL at each individual property would be subject to the written consent of each of the Owner Defendants (as defined in the OU1 Consent Decree), individually, at the time the NAUL is established. Similarly, NAULs would also be available for each Industri-plex Site Custodial Trust ("the Custodial Trust") OU1 property at the Site, subject to the Custodial Trust's written consent.

In June, 2014, MassDEP promulgated revisions to the Massachusetts Contingency Plan, 310 CMR 40.0000 (the "MCP") which, *inter alia*, provide that land use controls required as part of a selected remedy at disposal sites deemed by MassDEP to be adequately regulated pursuant to 310 CMR 40.0111, such as certain federal Superfund sites, may be implemented through a NAUL in accordance with 310 CMR 40.1070(1)(c).

The implementation of NAULs at OU1 properties in lieu of GEREs represents a change to the OU1 Consent Decree that will not materially affect the OU1 Consent Decree. The change from GEREs to NAULs would, however, affect Monsanto, ICI and any of the Owner Defendants who elects to execute a NAUL for an applicable OU1 property. The OU1 Consent Decree permits modifications to its terms and conditions that do not materially affect the OU1 Consent Decree, upon the written consent of all Parties affected by the modification. \(^1\)

Attached for Agencies' review and approval are the Site-specific model NAUL, along with Monsanto's and ICI's signed consents to the use of NAULs at OU1 properties. As noted, any of the Owner Defendants or the Custodial Trust, who agrees to use a NAUL for an applicable OU1 property in lieu of a GERE, must execute and submit a written consent upon submission of the NAUL for approval by the Agencies in the form attached as Exhibit G ("Owner NAUL Use Consent Letter") to the Site-specific model NAUL.

This letter ("Monsanto and ICI NAUL Use Request and Consent Letter") and the Agencies' approval letter ("EPA and DEP NAUL Use Approval and Consent Letter") will be attached to the property-specific NAULs as Exhibits E and F, respectively.

Thank you for your consideration of this request.

Sincerely

Todd Mai

ISRT Coordinator

cc: Michael Parker, Esq. David Peterson, EPA Andy Cohen, MassDEP

Attachments:

Site-specific model NAUL (including all exhibits)

Monsanto and ICI Signed Consents to Use of NAULs at OU1 properties in lieu of GEREs

¹ Section XXXI, Modification of the Consent Decree at 77.

STAUFFER MANAGEMENT COMPANY LLC

1800 Concord Pike

P.O. Box 15437

Wilmington, DE 19850-5437

October 21, 2016

Consent to Use of NAULs at OUL properties in lieu of GEREs

Industri-plex Superfund Site (OU-I) Woburn, Massachusetts EPA Site ID # MAD076580950 MassDEP Release Tracking # 3-0001731

The undersigned Stauffer Management Company LLC, as:

1) litigation agent to Bayer CropScience Inc. (as successor to Stauffer Chemical

Company).

- 2) successor to Stauffer Management Company (a Delaware corporation), and
- 3) assignee from ICI American Holdings, Inc.,

hereby consents to the request from various entities and other parties, as described in the attached letter from the Industri-Plex Site Remedial Trust to the United States Environmental Protection Agency. Region I and the Massachusetts Department of Environmental Protection dated October 21, 2016, to the use of Notices of Activity and Use Limitations at the OUI properties at the Industri-Plex Superfund Site as an alternative to the use of Grants of Environmental Restriction and Easement.

This consent is made and provided subject to all the terms and conditions of said letter, which are incorporated herein by reference.

Name: Charles Elmendorf, Senior Director. Environmental Remediation

On behalf of Stauffer Management Company I.L.C. as 1) litigation agent to Bayer

CropScience Inc., 2) successor to Stauffer Management Company (a Delaware

corporation), and 3) assignee from ICI American Holdings. Inc.



Monsanto Company Law Department 800 North Endbergs : Boulevard St. Louis, Missouri 63467 http://www.monsanto.com

Pharmacia LLC (fka Monsanto Company) Consent to Use of NAULs at OU1 properties in lieu of GEREs

Industri-plex Superfund Site (OU 1) Woburn, Massachusetts EPA Site ID # MAD076580950 MassDEP Release Tracking # 3-0001731

The undersigned Pharmacia LLC (fka Monsanto Company) and its respective successors and assigns hereby consent to the request from said entities and other parties, as described in the attached letter from the ISRT to the United States Environmental Protection Agency, Region I and the Massachusetts Department of Environmental Protection dated October 21, 2016, to the use of Notices of Activity and Use Limitations at the OUI properties at the Site as an alternative to the use of Grants of Environmental Restriction and Easement.

This consent is made and provided subject to all the terms and conditions of said letter, which are incorporated herein by reference.

Date: October 21, 2016

On behalf of Pharmacia LLC by its attorney-in-fact Monsanto Company

L. Glen Kurowski, Director, Environmental Afferirs, Monsanto Company

¹ This Monsanto entity is not a successor to or assignee of Pharmacia LLC with respect to Industri-Plex OU1 matters but rather is, by contract, defending and Indemnifying Pharmacia.

Industri-Plex Superfund Site Notice of Activity and Use Limitation Exhibit F Property Address: 100 Atlantic Avenue (Tax Lot 10-01-07) Woburn, MA 01801 Plan of Restricted Areas Lot IC – 31

EXHIBIT F

EPA AND MASSDEP NAUL USE APPROVAL AND CONSENT LETTER



October 21, 2016

Jennifer McWeeney, Project Manager Department of Environmental Protection Bureau of Waste Site Cleanup One Winter Street, 6th Floor Boston, MA 02108

Joseph LeMay
Industri-Plex Site Remedial Project Manager
US EPA – New England
5 Post Office Square, Suite 100
Mail Code: OSSR07-4
Boston, MA 02109-3912

Re: Industri-plex Superfund Site, Woburn, Massachusetts; MassDEP Release Tracking Number 3-0001731 and EPA ID # MAD076580950 (the "Site"), Operable Unit 1 ("OU1") - Modification of Institutional Controls to Allow Use of NAULs

Consent Decree entered on August 24, 1989 by the United States District Court for the District of Massachusetts in the matter styled, *United States of America v. Stauffer Chemical Company, et al.*, Civil Action No. 89-0195MC and *Commonwealth of Massachusetts v. Stauffer Chemical Company, et al.*, Civil Action No. 89-0196-MC; and recorded at the Middlesex South Registry of Deeds in Book 19837, Page 476 (the "OU1 Consent Decree")

Monsanto and ICI NAUL Use Request and Consent Letter

Dear Ms. McWeeney and Mr. LeMay:

On behalf of Stauffer Chemical Company, Stauffer Management Company, ICI American Holdings, Inc., and their respective successors and assigns ("ICI"), and Monsanto Company and its successors and assigns ("Monsanto"), the Industri-Plex Site Remedial Trust ("ISRT") makes the following request. Namely, the ISRT requests that the Massachusetts Department of Environmental Protection ("MassDEP") and the United States Environmental Protection Agency ("EPA") (together, MassDEP and EPA are referred to herein as the "Agencies") issue a joint letter approving the use of Notices of Activity and Use Limitation ("NAULs") as an alternate form of Institutional Controls at OU1 properties at the Site where a Grant of Environmental Restriction and Easement ("GERE") would otherwise be required pursuant the OU1 Consent Decree.

The NAULs would be substantially in the form of the attached Site-specific model

NAUL, and the use of a NAUL at each individual property would be subject to the written consent of each of the Owner Defendants (as defined in the OU1 Consent Decree), individually, at the time the NAUL is established. Similarly, NAULs would also be available for each Industri-plex Site Custodial Trust ("the Custodial Trust") OU1 property at the Site, subject to the Custodial Trust's written consent.

In June, 2014, MassDEP promulgated revisions to the Massachusetts Contingency Plan, 310 CMR 40.0000 (the "MCP") which, *inter alia*, provide that land use controls required as part of a selected remedy at disposal sites deemed by MassDEP to be adequately regulated pursuant to 310 CMR 40.0111, such as certain federal Superfund sites, may be implemented through a NAUL in accordance with 310 CMR 40.1070(1)(c).

Attached for Agencies' review and approval are the Site-specific model NAUL, along with Monsanto's and ICI's signed consents to the use of NAULs at OU1 properties. As noted, any of the Owner Defendants or the Custodial Trust, who agrees to use a NAUL for an applicable OU1 property in lieu of a GERE, must execute and submit a written consent upon submission of the NAUL for approval by the Agencies in the form attached as Exhibit G ("Owner NAUL Use Consent Letter") to the Site-specific model NAUL.

This letter ("Monsanto and ICI NAUL Use Request and Consent Letter") and the Agencies' approval letter ("EPA and DEP NAUL Use Approval and Consent Letter") will be attached to the property-specific NAULs as Exhibits E and F, respectively.

Thank you for your consideration of this request.

Sincerely,

Todd Majer

ISRT Coordinator

cc: Michael Parker, Esq. David Peterson, EPA Andy Cohen, MassDEP

Attachments:

Site-specific model NAUL (including all exhibits)
Monsanto and ICI Signed Consents to Use of NAULs at OU1 properties in lieu of GEREs

¹ Section XXXI. Modification of the Consent Decree at 77.

STAUFFER MANAGEMENT COMPANY LLC

1800 Concord Pike

P O Box 15437

Wilmington, DE 19850-5437

October 21, 2016

Consent to Use of NAULs at OUI properties in lieu of GERES

Industri-plex Superfund Site (OU-1) Woburn, Massachusetts EPA Site ID # MAD076580950 MassDEP Release Tracking # 3-0001731

The undersigned Stauffer Management Company LLC, as:

1) litigation agent to Bayer CropScience Inc. (as successor to Stauffer Chemica!

Company).

- 2) successor to Stauffer Management Company (a Delaware corporation), and
- 3) assignee from ICI American Holdings. Inc..

hereby consents to the request from various entities and other parties, as described in the attached letter from the Industri-Plex Site Remedial Trust to the United States Environmental Protection Agency, Region I and the Massachusetts Department of Environmental Protection dated October 21, 2016, to the use of Notices of Activity and Use Limitations at the OUI properties at the Industri-Plex Superfund Site as an alternative to the use of Grants of Environmental Restriction and Easement.

This consent is made and provided subject to all the terms and conditions of said letter, which are incorporated herein by reference.

Name: Charles Elmendorf, Senior Director. Environmental Remediation

On behalf of Stauffer Management Company LLC, as 1) litigation agent to Bayer

CropScience Inc., 2) successor to Stauffer Management Company (a Delaware

corporation), and 3) assignee from ICI American Holdings, Inc.

General Director Environmental Hemediation



MONSANTO COMPANY
LAW DEPARTMENT
800 NORTH LINDBERGI (BOULEVARD
ST. LOUIS, MISSOURI 63167
http://www.monsanto.com

Pharmacia LLC (fka Monsanto Company) Consent to Use of NAULs at OU1 properties in lieu of GEREs

Industri-plex Superfund Site (OU 1) Woburn, Massachusetts EPA Site ID # MAD076580950 MassDEP Release Tracking # 3-0001731

The undersigned Pharmacia LLC (fka Monsanto Company) and its respective successors and assigns hereby consent to the request from said entities and other parties, as described in the attached letter from the ISRT to the United States Environmental Protection Agency, Region I and the Massachusetts Department of Environmental Protection dated October 21, 2016, to the use of Notices of Activity and Use Limitations at the OU1 properties at the Site as an alternative to the use of Grants of Environmental Restriction and Easement.

This consent is made and provided subject to all the terms and conditions of said letter, which are incorporated herein by reference.

Date: October 21, 2016

On behalf of Pharmacia LLC by its attorney-in-fact Monsanto Company

L. Glen Kurowski, Director, Environmental Affairs, Monsanto Company

¹ This Monsanto entity is not a successor to or assignee of Pharmacia LLC with respect to industri-Plex OU1 matters but rather is, by contract, defending and indemnifying Pharmacia.

Industri-Plex Superfund Site Notice of Activity and Use Limitation Exhibit G Property Address: 100 Atlantic Avenue (Tax Lot 10-01-07) Woburn, MA 01801 Plan of Restricted Areas Lot IC - 31

EXHIBIT G

OWNER NAUL USE CONSENT

Industri-Plex Superfund Site Notice of Activity and Use Limitation Exhibit G Page 1 of 7 Property Address: 100 Atlantic Avenue (Tax Lot 10-01-07) Woburn, MA 01801 Plan of Restricted Areas Lot IC – 31

EXHIBIT G

OWNER NAUL USE CONSENT

WHEREAS, the United States Environmental Protection Agency ("EPA") and the Massachusetts Department of Environmental Protection ("MassDEP") (collectively EPA and MassDEP are referred to hereinafter as the "Agencies") and certain parties ("Settlers") entered into a consent decree that was entered on August 24, 1989 by the United States District Court for the District of Massachusetts in the matter styled, *United States of America v. Stauffer Chemical Company, et al.*, Civil Action No. 89-0195MC and *Commonwealth of Massachusetts v. Stauffer Chemical Company, et al.*, Civil Action No. 89-0196-MC; and recorded at the Middlesex South Registry of Deeds in Book 19837, Page 476 ("Consent Decree"). The Consent Decree set forth the Settlers' obligations for, among other things, the remedial actions ("Remedy") to be performed for Operable Unit I ("OU1") at the Industri-Plex Superfund Site located in Woburn, Massachusetts, MassDEP Release Tracking Number 3-0001731 and EPA ID # MAD076580950 (the "Site");

WHEREAS, Section X of the Consent Decree obligated the Settlers who were Landowners of land within OU1 and any and all of their Successors-In-Title, to inaugurate and subsequently comply with the Institutional Controls, which run with the land, described at Attachment B to the Remedial Design/Action Plan, found at Appendix I to the Consent Decree;

WHEREAS, the Industri-Plex Site Custodial Trust ("the Custodial Trust") was established pursuant to Section IX of the Consent Decree to receive, hold, manage, and/or sell real property and other assets to be conveyed by the Mark-Phillip Trust and William F. D'Annolfo, which land is also within OU1; and is required to inaugurate and comply with Institutional Controls;

WHEREAS, Salvatore Amico, as Trustee of RTC Realty Trust is an OU1 landowner who is a Settler or a Successor-In-Title to a Settler who was a landowner and currently owns the property described at Attachment A (the "Property");

WHEREAS, the final form of Institutional Controls contemplated by the Consent Decree is a Grant of Environmental Restriction and Easement ("GERE");

WHEREAS, in June, 2014, MassDEP promulgated revisions to the Massachusetts Contingency Plan, 310 CMR 40.0000 (the "MCP") which, *inter alia*, provide that land use controls required as part of a selected remedy at disposal sites deemed by MassDEP to be adequately regulated pursuant to 310 CMR 40.0111, such as certain federal Superfund sites, may be implemented through a Notice of Activity and Use Limitation ("NAUL"), in accordance with 310 CMR 40.1070(1)(c);

Industri-Plex Superfund Site Notice of Activity and Use Limitation Exhibit G Page 2 of 7 Property Address: 100 Atlantic Avenue (Tax Lot 10-01-07) Woburn, MA 01801 Plan of Restricted Areas Lot IC – 31

WHEREAS, the implementation of NAULs at OU1 properties in lieu of GEREs represents a change to the OU1 Consent Decree that will not materially affect the OU1 Consent Decree. The change from GEREs to NAULs would, however, affect (i) the Agencies; (ii) Stauffer Chemical Company, Stauffer Management Company, ICI American Holdings, Inc., and their respective successors and assigns ("ICI"), and Monsanto Company and its successors and assigns ("Monsanto"), and (iii) any of the Owner Defendants who elects to execute an NAUL for an applicable OU1 property, at the time such NAUL is established at each such property. The OU1 Consent Decree permits modifications to its terms and conditions that do not materially affect the OU1 Consent Decree, upon the written consent of all Parties affected by the modification; ¹

WHEREAS, Monsanto and ICI submitted to the Agencies a request to use NAULs at individual properties at the Site as an alternative to the use of GEREs, where such NAUL would be substantially in the form of a proposed Site-specific model NAUL, and where the use of an NAUL at each individual property would be subject to the written consent of each of the Owner Defendants (as defined in the OU1 Consent Decree), individually, at the time the NAUL would be established. Similarly, NAULs would also be available for each Industri-Plex Site Custodial Trust ("the Custodial Trust") OU1 property at the Site, subject to the Custodial Trust's written consent;

WHEREAS, Monsanto and ICI submitted signed consents to the use of NAULs at OU1 properties in lieu of GEREs, as described above;

WHEREAS, the Agencies issued a letter, dated November 1, 2016, approving the use of an NAUL at individual OU1 properties at the Site substantially in the form of the Site-specific model NAUL, where a GERE would otherwise be required pursuant to the Consent Decree, and subject to each of the Owner Defendants, individually, or the Custodial Trust, as applicable, written consent to the use of an NAUL at each's individual property in lieu of a GERE, at the time such NAUL is established;

WHEREAS, the Agencies issues their respective written consents to the use of NAULs at OU1 properties in lieu of GEREs, as described above; and

WHEREAS, Salvatore Amico, as Trustee of RTC Realty Trust desires to establish a NAUL at the Property in lieu of a GERE;

¹ Section XXXI. Modification of the Consent Decree at 77.

Industri-Plex Superfund Site Notice of Activity and Use Limitation Exhibit G Page 3 of 7 Property Address: 100 Atlantic Avenue (Tax Lot 10-01-07) Woburn, MA 01801 Plan of Restricted Areas Lot IC -31

NOW, THEREFORE, pursuant to Section XXXI of the Consent Decree, the undersigned hereby consents to the use of an NAUL in lieu of a GERE as the form of Institutional Controls at the Property.

Date:

Salvatore Amico, as Trustee of RTC Realty Trust

Attachment

Attachment A: Legal Description of the Property

Industri-Plex Superfund Site Notice of Activity and Use Limitation Exhibit G Page 4 of 7 Property Address: 100 Atlantic Avenue (Tax Lot 10-01-07) Woburn, MA 01801 Plan of Restricted Areas Lot IC – 31

Ţ

ATTACHMENT A

Legal Description of the Property (Lot IC-31)

Five certain parcels of land situated in Woburn, in the County of Middlesex and the Commonwealth of Massachusetts, bounded and described as follows:

Parcel One (Lot 56 on Land Court Plan 7312Y)

The land designated as Lot 56 as shown on a plan entitled "Subdivision Plan of Land in Woburn," dated October 21, 1996, prepared by the Massport Survey Unit, and filed with the Land Court as Land Court Plan 7312Y.

Said parcel is also described as that certain parcel of land, together with the improvements thereon, in Woburn, Middlesex County, Massachusetts, described as follows:

Beginning at the southeasterly corner of the herein described lot at a point on the northwesterly sideline of Atlantic Avenue; thence by Atlantic Avenue

- 1. S 64° 01' 54" W 125.00 feet to a point at the common corner of Lot 56 and Lot 55; thence by Lot 55
- 2. N 25° 58' 06" W 28.20 feet to a point, and
- 3. S 64° 01' 54" W 465.21 feet to a point at land now or formerly of the Boston and Maine Railroad; thence by the now or former Boston and Maine Railroad
- 4. N 25° 17' 10" W 273.17 feet to a point, and
- 5. N 84° 13' 40" W 9.63 feet to a point, and
- 6. N 25° 17' 10" W 1529.44 feet to a point of curve at the easterly sideline of New Boston Street; thence by New Boston Street
- 7. Northeasterly by a curve to the left having a radius of 149.75 feet a distance of 9.67 feet to a point at Lot 57; thence by Lot 57
- 8. S 25° 17' 10" E 326.77 feet to a point, and
- 9. N 64° 42' 50" E 300.41 feet to a point at Lot 54; thence by Lot 54
- 10. S 39° 56' 46" 292.09 feet to a point of curve, and
- 11. Southeasterly by a curve to the left having a radius of 309.06 feet a distance of 322.53 feet to a point, and
- 12. S 25° 17' 10" E 1004.90 feet to the point of beginning.

Parcel Two (Lot 65 on Land Court Plan 7312-1)

The land designated as Lot 65 as shown on a plan entitled "Subdivision Plan of Land in Woburn," dated October 21, 1996, prepared by the Massport Survey Unit, and filed with the Land Court as Land Court Plan 7312-1.

Industri-Plex Superfund Site Notice of Activity and Use Limitation Exhibit G Page 5 of 7 Property Address: 100 Atlantic Avenue (Tax Lot 10-01-07) Woburn, MA 01801 Plan of Restricted Areas Lot IC - 31

Said parcel is also described as that certain parcel of land, together with the improvements thereon, in Woburn, Middlesex County, Massachusetts, described as follows:

Beginning at the northwesterly corner of the herein described Lot at a point at the southeasterly line of land now or formerly of the Boston and Maine Railroad and at the southwesterly corner of Lot 56; thence by Lot 56

- 1. N 64° 01' 54" E 465.21 feet to a point, and
- 2. S 25° 58' 06" E 28.20 feet to a point of curve at the northwesterly sideline of Atlantic Avenue; thence by Atlantic Avenue
- 3. Southerly, southeasterly, and northeasterly by a curve to the left having a radius of 55.00 feet a distance of 228.86 feet to a point of reverse curve, and
- 4. Northeasterly by a curve to the right having a radius of 50.00 feet a distance of 50.97 feet to a point of tangent, and
- 5. N 64° 01' 54" E 34.84 feet to a point at Lot 66; thence by Lot 66
- 6. S 25° 17' 10" E 274.02 feet to a point, and
- 7. S 64° 42' 50" W 254.00 feet to a point, and
- 8. S 25° 17 10" E 136.00 feet, and
- 9. S 64° 42 50" W 18.00 feet to a point, and
- 10. S 25° 17 10" E 25.00 feet to a point, and
- 11. S 64° 42' 50" W 101.32 feet to a point, and
- 12. N 68° 47' 56" W 24.82 feet to a point, and
- 13. S 64° 42' 50" W 47.98 feet to a point, and
- 14. S 24° 42' 50' W 33.92 feet to a point at Lot 16; thence by Lot 16
- 15. N 63° 52' 55" W 79.64 feet to a point of curve, and
- 16. Northwesterly by a curve to the right having a radius of 350.00 feet a distance of 235.77 feet to a point at land now or formerly of the Boston and Maine Railroad; thence by the now or former Boston and Maine Railroad
- 17. N 25° 17' 10" W 239.41 feet to the point of beginning.

Parcel Three (Lot 61 on Land Court Plan 7312Z)

The land designated as Lot 61 as shown on a plan entitled "Subdivision Plan of Land in Woburn," dated October 21, 1996, prepared by the Massport Survey Unit, and filed with the Land Court Plan 7312Z.

Said parcel is also described as that certain parcel of land, together with the improvements thereon, in Woburn, Middlesex County, Massachusetts, described as follows:

Beginning at the northeasterly corner of the herein described lot at a point at the common corner of Lot 59; thence by Lot 59

Industri-Plex Superfund Site Notice of Activity and Use Limitation Exhibit G Page 6 of 7 Property Address: 100 Atlantic Avenue (Tax Lot 10-01-07) Woburn, MA 01801 Plan of Restricted Areas Lot IC - 31

- 1. S 15° 45' 44" E 94.64 feet to a point of curve, and
- 2. Westerly by a curve to the left having a radius of 50.00 feet a distance of 78.54 feet to a point of tangent, and
- 3. S 74° 14' 16" W 39.62 feet to a point at Lot 64; thence by Lot 64
- 4. S 89° 00' 00" W 368.99 feet to a point of curve, and
- 5. Westerly by a curve to the left having a radius of 1467.00 feet a distance of 468.85 feet to a point of compound curve, and
- 6. Southwesterly by a curve to the left having a radius of 194.00 feet a distance of 237.63 feet to a point, and
- 7. S 74° 14' 16" W 14.62 feet to a point of curve; thence continuing by Lot 56
- 8. Northwesterly by a curve to the right having a radius of 309.06 feet a distance of 309.28 feet to a point of curve at Lot 58; thence by Lot 58
- 9. Easterly by a curve to the right having a radius of 183.00 feet a distance of 160.31 feet to a point of reverse curve, and
- 10. Easterly by a curve to the left having a radius of 117.00 feet a distance of 45.07 feet to a point of tangent, and
- 11. S 84° 17' 16" E 14.09 feet to a point of curve, and
- 12. Northeasterly by a curve to the left having a radius of 11.00 feet a distance of 13.47 feet to a point of tangent, and
- 13. N 25° 34' 34" E 51.12 feet to a point of curve, and
- 14. Northeasterly by a curve to the right having a radius of 260.00 feet a distance of 204.71 feet to a point of compound curve, and
- 15. Easterly by a curve to the right having a radius of 1533.00 feet a distance of 489.94 feet to a point of tangent, and
- 16. N 89° 00' 00" E 444.28 feet to the point of beginning.

Parcel Four (Lot 62 on Land Court Plan 7312Z)

The land designated as Lot 62 as shown on a plan entitled "Subdivision Plan of Land in Woburn," dated October 21, 1996, prepared by the Massport Survey Unit, and filed with the Land Court as Land Court Plan 7312Z.

Said parcel is also described as that certain parcel of land, together with the improvements thereon, in Woburn, Middlesex County, Massachusetts, described as follows:

Beginning at the northwesterly corner of the herein described lot at a point at the common corner of Lot 58; thence by Lot 58

- 1. N 64° 42' 50" E 74.10 feet to a point, and
- 2. S 25° 15' 02" E 282.58 feet to a point at Lot 56; thence by Lot 56
- 3. N 39° 56' 46" W 292.09 feet to the point of beginning.

Industri-Plex Superfund Site Notice of Activity and Use Limitation Exhibit G Page 7 of 7 Property Address: 100 Atlantic Avenue (Tax Lot 10-01-07) Woburn, MA 01801 Plan of Restricted Areas Lot IC – 31

Parcel Five (Lot 63 on Land Court Plan 7312Z)

The land designated as Lot 63 as shown on a plan entitled "Subdivision Plan of Land in Woburn," dated October 21, 1996, prepared by the Massport Survey Unit, and filed with the Land Court as Land Court Plan 7312Z.

Said parcel is also described as that certain parcel of land, together with the improvements thereon, in Woburn, Middlesex County, Massachusetts, described as follows:

Beginning at the northeasterly corner of the herein described lot at the common corner of Lot 60 (Atlantic Avenue); thence by Lot 60

- 1. S 25° 58' 06" E 60.00 feet to a point on the northeasterly line of Lot 55; thence by Lot 55
- 2. S 64° 01' 54" W 34.84 feet to a point of curve, and
- 3. Southwesterly by a curve to the left having a radius of 50.00 feet a distance of 50.97 feet to a point of reverse curve; thence continuing by Lot 55 and by Lot 56
- 4. Southwesterly, westerly, and northeasterly by a curve to the right having a radius of 55.00 feet a distance of 228.86 feet to a point of tangent; thence by Lot 56
- 5. N 64° 01' 54" E 125.00 feet to the point of beginning.

Said parcels are also shown as Lot IC-31 on a plan entitled "Plan of Restricted Areas (Locus & Survey Control Network) prepared for: (now or formerly) RTC Realty Trust, Lot IC-31, Woburn, Massachusetts", prepared by Fieldstone Land Consultants, PLLC, dated March 9, 2020, and recorded in Middlesex South Registry of Deeds as Plan No. 211 of 2021.

For title reference, see deed from Monsanto Company and Stauffer Management Company, dated June 5, 1998, and filed with the Land Registration Office of the Middlesex South Registry of Deeds on June 12, 1998 as Document No. 1068776, creating Certificate of Title No. 211735, and deed from Resources for Responsible Site Management, Inc., Trustee for Industri-Plex Site Interim Custodial Trust, dated June 9, 1998, and filed with the Land Registration Office on June 12, 1998 as Document No. 1068778, creating Certificate of Title No. 211736.

Industri-Plex Superfund Site Notice of Activity and Use Limitation Exhibit H

Property Address: 100 Atlantic Avenue (Tax Lot 10-01-07) Woburn, MA 01801 Plan of Restricted Areas Lot IC - 31

EXHIBIT H

IC DESIGN STATEMENT



UNITED STATES ENVIRONMENTAL PROTECTION AGENCY

New England Region Five Post Office Square -- Suite 100 Boston, Massachusetts 02109-3912

INSTITUTIONAL CONTROL DESIGN STATEMENT INDUSTRI-PLEX SUPERFUND SITE OPERABLE UNIT 1

1. Introduction

Pursuant to the Comprehensive Environmental Response, Compensation, and Liability Act, 42 U.S.C. § 9601, et seq., ("CERCLA") and the National Contingency Plan, 40 CFR Part 300 (the "NCP"), this document contains a description of the basis for land use restrictions, the release event(s) or site history that resulted in the contaminated media that require institutional controls in the form of Activity and Use Limitations, and the uses and activities that are consistent and inconsistent with the Remedy (as described below).

Notices of Activity and Use Limitation ("NAULs") are necessary and appropriate at the Industriplex Superfund Site located in Woburn, Massachusetts; Massachusetts Department of Environmental Protection ("MassDEP") Release Tracking Number 3-0001731 and United States Environmental Protection Agency ("EPA") ID # MAD076580950 (the "Site"). The Site is listed on EPA's National Priorities List because contaminants remain in place at levels higher than those appropriate for unlimited use or unrestricted exposure; groundwater underlying the Site contains contaminants at levels that present an unacceptable risk of exposure; and certain remedial measures existing or constructed at the Site must be protected and maintained to ensure that the Remedy remains protective.

EPA's Record of Decision ("ROD") for Operable Unit 1 ("OU1") of the Site, dated September 30, 1986, specified the need for Institutional Controls to ensure the long-term performance and protectiveness of the Remedy. Accordingly, the Institutional Controls described herein are necessary and appropriate to ensure that the Remedy remains protective of human health and the environment. The remedy for the Site as described in the ROD and in any ROD Amendments or Explanation of Significant Differences is referred to herein and in the Notice as the "Remedy."

2. Development of Institutional Controls for the Site

A. Development of Institutional Controls for the Site in the form of a GERE

The Institutional Controls were developed pursuant to a judicially approved consent decree in connection with the OU1 ROD, entered into in August 1989 among the United States of America, the Commonwealth of Massachusetts and various potentially responsible parties



involved with the Site (the "Consent Decree"). Pursuant to the Consent Decree, certain response actions were specified for OU1 and then current landowners and all subsequent landowners within OU1 were required to adopt and comply with certain Institutional Controls which would run with the land (as further defined in the Consent Decree). The Consent Decree specified that the paramount purpose of the Institutional Controls would be the preservation of the continued effectiveness of the Remedy in order to protect human health and the environment. In addition, the Consent Decree provides that, to the extent that it is feasible to do so consistent with this paramount purpose, EPA and MassDEP (collectively, the "Agencies") may permit designs of Institutional Controls that permit the greatest possible use and enjoyment of the Site or parts of the Site.

In 1992, EPA approved the 100% Remedial Design for the Remedy (prepared by Golder Associates). In 2008, the Master Cover Certification Report for the Remedy (soil, sediment and air response actions) was completed documenting construction completion of the Remedy (i.e., for soil and sediments, various engineered and equivalent covers; and for air, a gas collection and treatment system) and its location on each property. In addition, Cover Certification Reports relevant to each OU1 property were prepared, distributed to each OU1 property owner, and published on www.epa.gov/superfund/industriplex ("EPA's Region 1 website"). Any further approved modifications to the Cover Certification Reports are documented in As-Built Record Drawings, which are also published on EPA's Region 1 website.

Subsequently, EPA, MassDEP and the Industri-plex Site Remedial Trust ("ISRT") developed instructions for inaugurating the Institutional Controls (the "Inauguration Plan") on each OU1 property; these were then approved by MassDEP and EPA.

The ISRT is one of two trust entities that were created pursuant to the Consent Decree, and it is involved with funding, supervising and coordinating OU1. The form of Institutional Controls contemplated in the Inauguration Plan is a Grant of Environmental Restriction and Easement ("GERE"). On August 23, 2002, the Agencies distributed a draft GERE to OU1 landowners for review and comment; and, after considering the comments that were submitted, the Agencies developed and approved the Model GERE, dated March 12, 2005, which is published on EPA Region 1's website.

Property-specific GEREs have been inaugurated for three of the OU1 properties.

B. Modification of Institutional Controls to Allow Use of NAULs

In June 2014, MassDEP promulgated revisions to the Massachusetts Contingency Plan, 310 CMR 40.0000 (the "MCP") which, *inter alia*, provide that land use controls required as part of a

¹ The Consent Decree was entered on August 24, 1989 by the United States District Court for the District of Massachusetts in the matter styled, *United States of America v. Stauffer Chemical Company, et al.*, Civil Action No. 89-0195MC and *Commonwealth of Massachusetts v. Stauffer Chemical Company, et al.*, Civil Action No. 89-0196-MC; and recorded at the Middlesex South Registry of Deeds in Book 19837, Page 476. A copy of the Consent Decree can be found at EPA's Region 1 website.

selected remedy at disposal sites deemed by MassDEP to be adequately regulated pursuant to 310 CMR40.0111, such as certain federal Superfund sites, may be implemented through an NAUL, in accordance with 310 CMR 40.1070(1)(c).

On October 21, 2016, following a prior request and review by the Agencies, ICI² and Monsanto³ submitted a proposal ("Monsanto and ICI NAUL Use Request and Consent Letter")⁴ for Owner Defendants⁵ and the Custodial Trust⁶ to have the option to establish an NAUL at the individual properties owned by Owner Defendants and the Custodial Trust throughout the Site, in lieu of establishing a GERE at each such property, based on a Site-specific model NAUL. ICI's and Monsanto's proposed Site-specific model NAUL included this Design Statement and its exhibits (the "Site-specific model NAUL") and their respective signed, written consents to the same, subject to the Agencies' approval

On November 1, 2016, the Agencies issued a joint approval letter ("EPA and DEP NAUL Use Approval and Consent Letter") ⁷ approving the use of an NAUL at each individual OU1 property at the Site based upon the Site-specific model NAUL, where a GERE would otherwise be required pursuant to the Consent Decree. The Agencies' approval was issued subject to each Owner Defendant's or the Custodial Trust's written consent, respectively, for each individual OU1 property where an NAUL is established.

Once finalized from the Site-specific model NAUL, each Owner Defendant and Custodial Trust proprety-specific NAUL also requires the Agencies' written approval.

The Monsanto and ICI NAUL Use Request and Consent Letter, including the Site-specific model NAUL, and the EPA and DEP NAUL Use Approval and Consent Letter are also each published

² As defined in the Consent Decree, ICI means Stauffer Chemical Company, Stauffer Management Company, ICI American Holdings, Inc., and their successors and assigns.

³ As defined in the Consent Decree, Monsanto means Monsanto Company and its successors and assigns.

See Monsanto and ICI NAUL Use Request and Consent Letter, at Exhibit E to the NAUL

SAS defined in the Consent Decree, the Owner Defendants mean each of the following and their successors and assigns: ATLANTIC AVENUE ASSOCIATES, INC.; BOSTON EDISON COMPANY; THE BOYD CORPORATION; STEPHEN DAGATA and ADELINE DAGATA; MARY E. FITZGERALD and JOHN J. MULKERIN, as TRUSTEES OF THE NODRAER REALTY TRUST; HIRO K. GANGLANI and SUNDER K. GANGLANI; MICHAEL A. HOWLAND, individually and as TRUSTEE OF ATLANTIC AVENUE TRUST; LIPTON INDUSTRIES, INC.; RONALD F. LISS; MASSACHUSETTS BAY TRANSPORTATION AUTHORITY; RICHARD G. MIZZONI, METROPHANE ZAYKA, JR., NICHOLAS ZAYKA, and PETER ZAYKA, as TRUSTEES OF THE AERO REALTY TRUST; PAUL X. O'NEILL and PHYLLIS O'NEILL, as TRUSTEES OF THE P.X. REALTY TRUST; PEBCO COMPANY; POSITIVE START REALTY, INC.; AUGUSTINE P. SHEEHY; PETER J. VOLPE; THE WELLES COMPANY; WINTER HILL STOREHOUSE, INC.; CITY OF WOBURN; and WOODCRAFT SUPPLY CORPORATION.

The Industri-plex Site Custodial Trust ("the Custodial Trust") was established pursuant to the Consent Decree to receive, hold, manage, and/or sell real property and other assets to be conveyed by the Mark-Phillip Trust and

receive, hold, manage, and/or sell real property and other assets to be conveyed by the Mark-Phillip Trust and William F. D'Annolfo, and to arrange for payment of the proceeds or value realized from those assets as directed in the Consent Decree. As defined in the Consent Decree, Mark-Phillip Trust means WILLIAM A. D'ANNOLFO, FRANK P. D'ANNOLFO, SHIRLEY J. MARTINEK, JOHN A. DELROSSI, and SAMUEL SAITZ, individually and as present and former TRUSTEES of THE MARK-PHILLIP TRUST, and all successor trustees.

⁷ See EPA and DEP NAUL Use Consent Letter, at Exhibit F to the NAUL.

on EPA's Region 1 website.8

The option to implement NAULs at OU1 in lieu of GEREs represents a change to the Consent Decree that will not materially affect the Consent Decree. The change from GEREs to NAULs would, however, affect the following parties to the Consent Decree: EPA on behalf of the United States, MassDEP on behalf of the Commonwealth of Massachusetts, Monsanto, ICI and each Owner Defendant who elects to execute an NAUL for an applicable OU1 property in lieu of a GERE. In addition, the Custodial Trust, created pursuant to the Consent Decree but not a party to the Consent Decree, would also be affected with respect to each OU1 property it owns. The Consent Decree permits modifications to its terms and conditions that do not materially affect the Consent Decree, upon the written consent of all Parties affected by the modification.⁹

Any Owner Defendant or the Custodial Trust who agrees to use this Design Statement and associated NAUL for an applicable OU1 property in lieu of a GERE must execute and submit a written consent upon submission of the NAUL for approval by the Agencies, in the form attached as Exhibit G ("Owner NAUL Use Consent Letter") to the NAUL. The Monsanto and ICI NAUL Use Request and Consent Letter, the EPA and DEP NAUL Approval and Use Consent Letter and the applicable Owner NAUL Use Consent Letter shall be recorded with each NAUL.

The terms used in this Design Statement, including all exhibits, which are expressly identified as being defined in the Consent Decree, shall have the meanings set forth in the Consent Decree. All other terms used in this Design Statement, including all exhibits, shall have the meanings set forth in Exhibit A ("Definitions") of the NAUL; or if not defined therein, then as ascribed to them in the Consent Decree; in Section 101 of CERCLA; in the National Contingency Plan, 40 CFR Part 300; in Section 2 of Massachusetts General Laws Chapter 21E; and/or in the MCP, as applicable.

3. Site History/Background

The Site is a 245-acre industrial park located in Woburn, Massachusetts. Various manufacturing facilities operated on the Site from 1853 to 1968. From 1853 through 1931, OU1 of the Site was home to various chemical manufacturing operations that produced chemicals for the local textile, leather, and paper industries, the main products being sulfuric acid and related chemicals. Other chemicals produced at OU1 include arsenic insecticides and organic chemicals such as phenol, benzene, picric acid, toluene, and trinitrotoluene. Beginning in 1935, OU1 was used for the manufacturing of glue from animal hides, which continued until mid-1969, when operations ceased. The waste products resulting from 115 years of industrial activities were disposed of throughout a large portion of OU1. In addition, waste deposits from some areas within OU1 were excavated and relocated elsewhere within OU1 during re-development activities conducted between 1970 and 1979. These redevelopment activities caused significant releases of odors

^{*} www.epa.gov/superfund/industriplex

⁹ Section XXXI. Modification of the Consent Decree at 77.

(e.g. hydrogen sulfide) to the atmosphere within the community and surrounding cities/towns and disrupted public welfare leading to investigations and incorporation into the federal Superfund Program. Together, these activities resulted in the release of hazardous substances to soil (e.g. arsenic, lead, chromium, etc.,) and groundwater (arsenic, chromium, benzene, toluene, ammonia, naphthalene, etc.,) within much of OU1.

Extensive investigation of conditions within OU1 of the Site was performed between 1982 and 1990. Based on this investigative work, EPA selected the Remedy that is being implemented by the potentially responsible parties. The Remedy includes the following elements:

- A. Design and construction of permeable caps over approximately 105 acres of soils and sediments contaminated with lead, arsenic and chromium in excess of concentrations of 300 parts per million ("ppm"), 600 ppm, and 1000 ppm, respectively. The permeable caps consist of various designed covers containing 16 inches of clean fill and a geotextile fabric placed over the contaminated soils and sediments, and equivalent covers such as concrete foundations or bituminous parking lots (i.e., from existing buildings, structures and pavement). This element of the Remedy serves to prevent physical contact with the contaminated soils and sediments, including areas of OU1 containing concentrations of waste animal hides and hide residues, referred to as the West, East-Central and South Hide Piles;
- B. Design and construction of an impermeable cap over the approximately five acres of the East Hide Pile, including as part of a gas collection and treatment system. This element of the Remedy prevents the infiltration of water through the hide pile, and prevents the release of hydrogen sulfide gas into the atmosphere;
- C. Design and construction of an interim groundwater treatment system to treat a groundwater hot spot contaminated with toluene and benzene. This interim system was designed to reduce the concentration of the hot spot by eighty percent and to limit contamination migration off-site;¹⁰
- D. Implementation of a Groundwater and Surface Water Investigation Plan (GSIP) to evaluate the degree of groundwater and surface water contamination at the Site; and
- E. Design and implementation of Institutional Controls for OU1 which will restrict future land use.

The Remedy includes areas designated as "Class D Land" and "Class C Land" on the Plan of

¹⁰ The 2006 Record of Decision for Operable Unit 2 of the Site ("OU2") selected a permanent OU2 groundwater remedy that supersedes the interim groundwater remedy component of OU1. As a result of investigations performed pursuant to the OU2 groundwater remedy, additional land included in OU1 may in the future be designated as Class A Land, which is described below.

Restricted Areas. These areas are covered with an engineered cover or equivalent cover (consisting of ground-covering structures and/or features), both of which are intended to prevent exposure to contaminated soil. A portion of Class D Land also includes a gas collection and treatment system. Groundwater beneath these areas may also be contaminated with arsenic, chromium, lead, benzene, toluene, ammonia, naphthalene or other hazardous materials and/or substances exceeding applicable local, State and/or federal standards.

In other areas within OU1, designated as "Class B Land" on the Plan of Restricted Areas (defined below), soil is not known to contain hazardous substances within the top 0" - 36" interval at levels requiring remedial action to protect human health and/or the environment based upon limited data collected during the OU1 Remedial Design. Soil conditions at depths greater than 36 inches are unknown. However, given the proximity of such soils to Class C and/or Class D Land, they may contain hazardous substances at such levels in some isolated locations or 36" below the ground surface.

In those areas of OU1 designated as "Class A Land" on the Plan of Restricted Areas, soil does not contain hazardous substances exceeding action levels under CERCLA, but groundwater may contain hazardous substances at levels that present an unacceptable risk of exposure.

Institutional Controls are required for all properties within OU1 which contain areas classified as Class A, B, C and/or D Land. The Institutional Controls will notify landowners of activities and uses consistent and inconsistent with maintaining the Remedy for each class of land, and of obligations and conditions necessary to maintain the Remedy for each class of land. Attached at Exhibit C to the NAUL is a photo-reduced copy of the plan of the Site which shows information such as the Site boundaries and individual properties within the Site, including a lot identification number established for each property for purposes of Institutional Controls ("IC Lot Number"), and the various classes of land located within OU1. A similar but full-size copy of the plan will be recorded with each NAUL (along with property-specific plans showing additional detail) which identifies (by IC Lot Number) the parcel that is subject to the NAUL (collectively, these plans will be referred to as the "Plan of Restricted Areas"). Also, see attached to this Design Statement a drawing depicting the Restricted Areas for all the OU1 properties entitled "Plan of Restricted Areas, Industri-plex Superfund Site, Operable Unit 1 Properties, Woburn, Massachusetts." More detailed information about OU1 can be found in the OU1 ROD and in the Master Cover Certification Report for OU1, both of which are on file (along with many other Site reports and other documentation) at the Woburn Public Library, 45 Pleasant Street, Woburn, Massachusetts, and at the EPA Records Center, located at EPA Region 1, 5 Post Office Square, Boston, Massachusetts. The information is also available on EPA's Industri-Plex Superfund Site web site (www.epa.gov/superfund/industriplex).

- 4. <u>Summary of Required Institutional Controls</u>. In order to preserve the integrity of the Remedy so that it remains protective of human health and the environment in the long term, the following Institutional Controls are necessary.
 - A. <u>Uses And Activities Consistent With Maintaining The Remedy</u>. Uses and activities consistent with maintaining the Remedy for Class D Land, Class C

Land, Class B Land and Class A Land, as such classes of land are specified below, are:

i. For Class D Land:

- a. excavation or other disturbance of the Engineered Cover for the limited purposes of landscaping and horticulture, using only herbaceous and small woody, shallow-rooted plants which will not penetrate or otherwise adversely affect the geotextile or geomembrane portion of the Engineered Cover; and installing, maintaining and repairing fences, irrigation systems and/or exterior lighting systems, if:
 - (1) such excavation or other disturbance, if within twelve (12) inches of the geotextile or geomembrane, is conducted solely by hand (i.e., without the use of any power equipment or power tools);
 - (2) such excavation or other disturbance does not penetrate the geotextile or geomembrane portion of the Engineered Cover;
 - (3) such excavation or other disturbance, including any associated temporary on-site storage of excavate, is conducted in a timely manner;
 - (4) any disturbed portion of such Engineered Cover is restored to its original thickness or greater and to the same type of Cover, both as shown on the As Built Records and/or Cover Certification Report, immediately upon completion of the excavation or other disturbance; and
 - (5) no project involving work conducted under this provision exceeds sixty (60) days in duration;
- b. disturbance of the Cover for the purpose of performing Normal Maintenance, subject to the following conditions:
 - (1) such disturbance is capable of being conducted, and is be conducted, without exposing or coming into contact with the soil or groundwater underlying the Cover; and
 - (2) such disturbance does not result in a Permanent Cover Modification; and
- extraction and use of groundwater for the purposes of sampling monitoring wells, if such extracted groundwater is disposed of in accordance with applicable federal, State or local laws, regulations or ordinances.

ii. For Class C Land:

a. excavation or other disturbance of the Engineered Cover for the limited purposes of landscaping and horticulture, using only herbaceous and small woody, shallow-rooted plants which will not penetrate or

Page 7 of 15

otherwise adversely affect the geotextile or geomembrane portion of the Engineered Cover; and installing, maintaining and repairing fences, irrigation systems and/or exterior lighting systems if:

- (1) such excavation or other disturbance, if within twelve (12) inches of the geotextile or geomembrane, is conducted solely by hand (i.e., without the use of any power equipment or power tools);
- (2) such excavation or other disturbance does not penetrate the geotextile or geomembrane portion of the Engineered Cover;
- (3) such excavation or other disturbance, including any associated temporary on-site storage of excavate, is conducted in a timely manner;
- (4) any disturbed portion of such Engineered Cover is restored to its original thickness or greater and to the same type of Cover, both as shown on the As Built Records and/or Cover Certification Report, immediately upon completion of the excavation or other disturbance; and
- (5) no project involving work conducted under this provision exceeds sixty (60) days in duration;
- b. disturbance of the Cover for the purpose of performing Normal Maintenance, subject to the following conditions:
 - such disturbance is capable of being conducted, and is conducted, without exposing or coming into contact with the soil or groundwater underlying the Cover; and
 - (2) such disturbance does not result in a Permanent Cover Modification; and
- extraction and use of groundwater for the purposes of sampling monitoring wells, if such extracted groundwater is disposed of in accordance with applicable federal, State or local laws, regulations or ordinances.

iii. For Class B Land:

- a. excavation and backfilling outside the boundaries of Clean Corridors, including the removal of debris and accumulated soil and sediment from drainage areas and structures (e.g., culverts, channels, basins) if:
 - (1) the total volume of material excavated anywhere within the Property does not exceed ten (10) cubic yards;
 - (2) the depth of the excavation does not exceed three (3) feet;
 - (3) such excavation shall only be permitted provided that no soil is disposed of, or is required to be disposed of, off of the Property; and

- (4) such excavation, including any associated temporary on-site storage of excavate, is conducted in a timely manner; not to exceed sixty (60) days in duration;
- b. excavation and backfilling within the boundaries of Clean Corridors if:
 - (1) such excavation is only within the bounds of the geotextile or other material bounding the Clean Corridors, and does not penetrate such geotextile or other material nor otherwise disturb the soil or other material outside such bounds; and
 - (2) such excavation, if within twelve (12) inches of the geotextile, is conducted solely by hand (i.e., without the use of any power equipment or power tools); and
- c. extraction and use of groundwater for the purposes of sampling monitoring wells, provided such extracted groundwater is disposed of in accordance with applicable federal, State or local laws, regulations or ordinances.

iv. For Class A Land:

- extraction and use of groundwater for the purposes of sampling monitoring wells, if such extracted groundwater is disposed of in accordance with applicable federal, State or local laws, regulations or ordinances.
- B. <u>Uses And Activities Inconsistent With Maintaining The Remedy</u>. Uses and activities inconsistent with maintaining the Remedy for Class D Land, Class C Land, Class B Land and Class A Land, as such classes of land are specified below, are:

i. For Class D Land:

- excavating, drilling, or otherwise disturbing the Cover and/or the soil underlying the Cover, unless in strict compliance with the Work Protocols;¹¹
- b. extracting, pumping, consuming, exposing, or otherwise using groundwater, unless in strict compliance with the Work Protocols;
- c. planting vegetation which would impair the effectiveness of the Cover, including, without limitation, deep-rooted trees and other vegetation the roots of which would likely grow to breach or otherwise impair the geotextile or geomembrane portion of the Cover;

¹¹ Whenever the NAUL identifies an activity or use as inconsistent with maintaining the Remedy, unless conducted in strict compliance with the Work Protocols, or otherwise requires compliance with the Work Protocols in order to maintain the Remedy, the NAUL refers to the requirements set forth in the Work Protocols, attached as Exhibit I to the NAUL.

- d. commercial or industrial activity or use;,
- e. residential activity or use;
- f. daycare or school activity or use;
- g. agricultural activity or use; or
- h. any activity or use which would interfere with, or would be reasonably likely to interfere with, the implementation, effectiveness, integrity, operation or maintenance of the Remedy.

ii. For Class C Land:

- excavating, drilling, or otherwise disturbing the Cover and/or the soil underlying the Cover, unless in strict compliance with the Work Protocols;
- b. extracting, pumping, consuming, exposing or otherwise using groundwater, unless in strict compliance with the Work Protocols;
- c. planting vegetation which would impair the effectiveness of the Cover, including without limitation deep-rooted trees and other vegetation the roots of which would likely grow to breach or otherwise impair the geotextile or geomembrane portion of the Engineered Cover;
- d. residential activity or use;
- e. daycare or school activity or use;
- f. agricultural activity or use; or
- g. any activity or use which would interfere with, or would be reasonably likely to interfere with, the implementation, effectiveness, integrity, operation or maintenance of the Remedy.

iii. For Class B Land:

- excavating, drilling, or otherwise disturbing the soil or ground covering features, including building foundations, slabs and/or underlying soils, unless in strict compliance with the Work Protocols;
- b. extracting, pumping, consuming, exposing or otherwise using groundwater, unless in strict compliance with the Work Protocols;
- c. residential activity or use;
- d. daycare or school activity or use;
- e. agricultural activity or use; or
- f. any activity or use which would interfere with, or would be reasonably likely to interfere with, the implementation, effectiveness, integrity, operation or maintenance of the Remedy.

iv. For Class A Land:

- a. extracting, pumping, consuming, exposing or otherwise using groundwater, unless in strict compliance with the Work Protocols;
- b. residential activity or use;
- c. daycare or school activity or use; or
- d. any activity or use which would interfere with, or would be reasonably likely to interfere with, the implementation, effectiveness, integrity, operation or maintenance of the Remedy.
- Obligations and Conditions Necessary to Maintain the Selected Remedy. The following
 obligations and/or conditions are necessary and shall be undertaken at each OU1 property
 to maintain the Remedy and to avoid compromising the Permanent Solution that has been
 achieved for the Site.
 - A. Inspection Inspection Report. Owner must engage an Independent Professional or a Professional Engineer (P.E. Civil), who: (i) familiarizes himself with the Property and that portion of the Remedy situated on the Property and on any abutting properties, including the uses and activities inconsistent with maintaining the Remedy listed in this NAUL and any related construction plans and documentation (including, if the Property contains any Class C Land or Class D Land, the As Built Records and/or the Cover Certification Report); (ii) conducts periodic visual, non-intrusive inspections of the Restricted Areas to ensure that Owner is in compliance with these restrictions; and, (iii) if the Property contains any Class C Land or Class D Land, also conducts periodic visual, non-intrusive inspections of the Cover in order to monitor its condition and protectiveness to ensure that it is maintained in accordance with the As Built Records and/or the Cover Certification Report, as the case may be. Performance of this obligation includes the following:
 - i. Conducting all such inspections at least once every calendar year during the three-month period beginning on March 1st and ending on May 31st, or with such greater frequency as the Independent Professional or Professional Engineer, MassDEP and EPA, or Owner may determine is warranted taking into consideration the particular uses and activities at the Property and, if applicable, the condition of the Cover; and, if the Property contains any Class C Land or Class D Land, within seven (7) days of receipt of written notice from MassDEP of the occurrence of a twenty-five (25) year, twenty-four (24) hour storm event; or, with the written approval of MassDEP and EPA, with such lesser frequency as MassDEP and EPA, in its sole discretion, may determine is warranted taking into consideration the particular uses and activities at the Property.
 - ii. No later than fourteen (14) days after conducting each such inspection, Owner must submit to MassDEP and EPA, respectively, with a copy to

Settlers, ¹² a written inspection report, prepared by the Independent Professional or Professional Engineer who performed the inspection, summarizing the results of the inspection and stating:

- a. whether any uses or activities inconsistent with maintaining the Remedy have occurred or are occurring on the Property;
- b. if applicable, whether the Cover is in good condition and repair;
- c. including any supporting information upon which such determinations are based, as applicable; and
- d. including with each such inspection report a written statement, signed by Owner, stating that (a) Owner has personally reviewed the inspection report and that (b) the inspection report is true, accurate and complete; if Owner is a corporate entity, a duly authorized officer of the corporation signing the inspection report on behalf of Owner.
- iii. Performance and preparation of all inspections and reports required for Class C Land and Class D Land pursuant to this subparagraph 5.A., respectively, in accordance with the Cover Inspection Plan, set forth in Exhibit J ("Cover Inspection Plan") to the attached NAUL.
- B. Normal Maintenance. The provisions of this subparagraph 5.B. shall only apply if the Property contains Class C Land or Class D Land. Owner must perform Normal Maintenance of Class C Land and Class D Land, in a timely fashion as required to maintain the integrity and effectiveness of that portion of the Remedy situated on the Property, and no later than ninety (90) days from the time when Owner first knows or reasonably should have known of the condition requiring the performance of such Normal Maintenance. In determining whether Normal Maintenance is needed, and in the performance of Normal Maintenance, Owner must consider not only information that a landowner would ordinarily possess, but also information contained in the Cover Certification Report and obtained during the inspections performed at the Property pursuant to subparagraph 5.A. ("Inspection, Inspection Report").
 - i. Provided, however, that in the event that Owner believes that such Normal Maintenance is needed as the result of a Defect in the Remedy, then in lieu of performing such Normal Maintenance within the required time period set forth above, Owner may instead, within the same time period, submit a written request to EPA for a determination under the Consent Decree of whether such Normal Maintenance is needed as the result of a Defect in the Remedy. Owner shall provide a copy of such submittal to MassDEP and Settlers Owner's submittal shall include a written statement by an

¹² The term "Settlers" is identified in the Consent Decree and in Exhibit A to the NAUL. The NAUL establishes a procedure for providing the notice of such submissions to the appropriate parties.

Independent Professional asserting that, in his or her professional opinion, the need for such Normal Maintenance is due to a Defect in the Remedy, and explaining the basis for such opinion. This statement must be signed by the Independent Professional, and must be accompanied by his or her supporting analysis, and other documentation as appropriate. The time period for this submittal may only be extended with the prior, written approval of MassDEP and EPA.

- ii. If EPA determines, pursuant to the Consent Decree, that such Normal Maintenance is needed as the result of a Defect in the Remedy, then Owner's obligations to fund and perform such Normal Maintenance would be determined (along with those of other parties bound under Section IV.A of the Consent Decree) pursuant to and in accordance with the terms and provisions of the Consent Decree and its appendices, including without limitation Sections VII.A, VII.B, VII.C(8) and X.D of the Consent Decree and Section F.3.e of Appendix I (Remedial Design/Action Plan) of the Consent Decree. Otherwise, Owner would fund and perform such Normal Maintenance in accordance with the terms and provisions of the NAUL.
- iii. Nothing herein is intended to impair or otherwise affect whatever rights

 Owner may possess pursuant to the Consent Decree, if any, to pursue and
 obtain recovery from any other person or entity for costs associated with
 Normal Maintenance.
- C. Operation and Maintenance Plan. The provisions of this subparagraph 5.C. shall only apply if the Property contains Class C Land or Class D Land. Owner may be obligated to fund and implement the activities required by the Operation and Maintenance Plan at the Property, in accordance with the terms and provisions of the Consent Decree, including without limitation its appendices, and any obligations under this NAUL would not limit or modify any additional obligations to perform such activities on the Property or elsewhere within the Site under the Consent Decree, including without limitation its appendices.
- D. Remedy Failure: Preliminary Action, Notification and Repair. The provisions of this subparagraph 5.D shall only apply if the Property contains Class C Land or Class D Land.
 - i. In the event of any Remedy Failure, Owner must immediately implement such preliminary action as is reasonably necessary to prevent potential human exposure to, and/or releases of, soil and/or groundwater due to the Remedy Failure.
 - ii. Unless the work necessary to repair the Remedy Failure falls within the definition of Normal Maintenance, Owner must notify MassDEP, EPA, and Settlers of such Remedy Failure, orally no more than twenty-four (24) hours from the time Owner first knows or reasonably should have known of such Remedy Failure, and in writing no more than five (5) business days from the

time that Owner first knows or reasonably should have known of such Remedy Failure.

- iii. Owner must, within twenty-one (21) days of such written notification, prepare and submit to MassDEP and EPA, respectively, with a copy to Settlers, a work plan for the repair of the Remedy Failure, in accordance with the Work Protocols. After submittal of such work plan and any review and approval required pursuant to the Work Protocols, Owner must promptly conduct the repair in accordance with such work plan and otherwise comply with all applicable requirements of the Work Protocols.
- iv. Provided, however, that in the event that Owner believes that such Remedy Failure is the result of a Defect in the Remedy, then in lieu of submitting such work plan within twenty-one (21) days of the date when such written notification is due, Owner may instead, within the same time period, submit a written request to EPA for a determination under the Consent Decree of whether such Remedy Failure is the result of a Defect in the Remedy. Owner must provide a copy of such submittal to MassDEP and Settlers. Owner's submittal must include a written statement by an Independent Professional asserting that, in his or her professional opinion, the Remedy Failure is the result of a Defect in the Remedy, and explaining the basis for such opinion. This statement must be signed by the Independent Professional, and must be accompanied by his or her supporting analysis, and other documentation as appropriate. The time period for this submittal may only be extended with the prior, written approval of MassDEP and EPA.
- v. If EPA determines, pursuant to the Consent Decree, that such Remedy Failure is the result of a Defect in the Remedy, then Owner's obligations to fund and perform response actions to cure the Remedy Failure, beyond those response actions taken pursuant to subparagraph 5.D.i., above, would be determined (along with those of other parties bound under Section IV.A of the Consent Decree) pursuant to and in accordance with the terms and provisions of the Consent Decree and its appendices, including without limitation Sections VII.A, VII.B, VII.C(8) and X.D of the Consent Decree and Section F.3.e of Appendix I ("Remedial Design/Action Plan") to the Consent Decree. Otherwise, Owner must fund and perform response actions to cure such Remedy Failure in accordance with this NAUL.
- vi. Nothing herein would impair or otherwise affect whatever rights Owner may possess pursuant to the Consent Decree, if any, to pursue and obtain recovery from any other person or entity for costs incurred to cure a Remedy Failure.
- E. <u>Notification of Other Violations</u>. Owner must timely notify MassDEP and EPA of any violation of this NAUL of which Owner becomes aware, except to the extent otherwise required or waived in subparagraph 5.D, above.

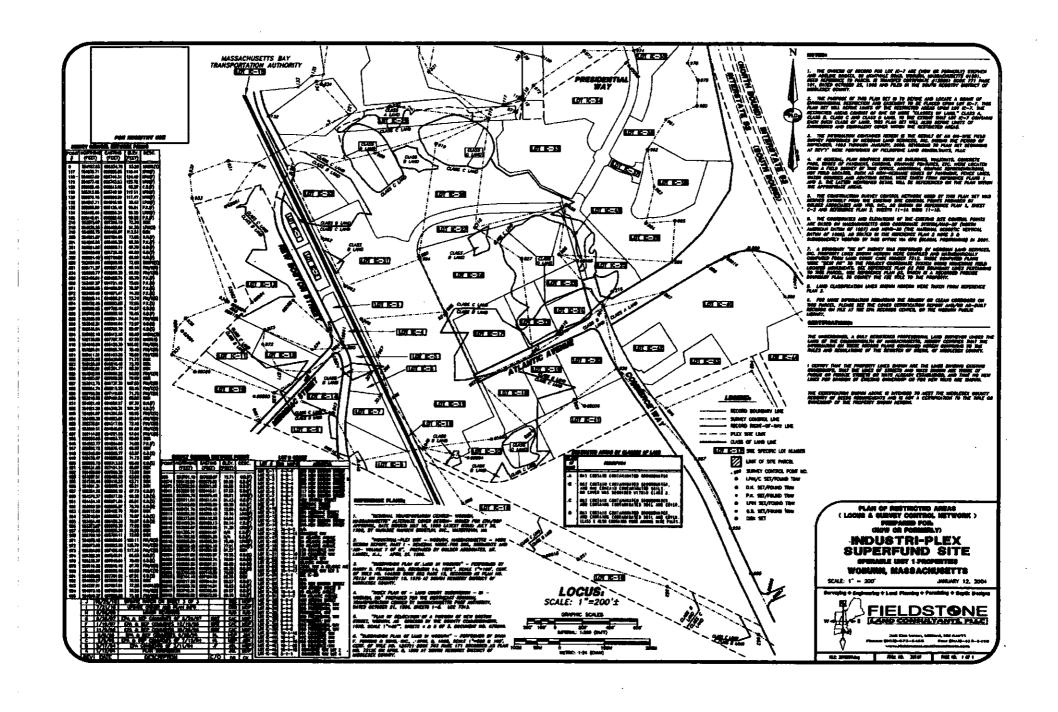
F. Permit and Approval Related Notifications.

- i. Owner, at the time that it submits any application to obtain a permit or approval from any governmental or other authority for any use or activity within the Restricted Areas, must provide that authority with a copy of this NAUL and with written notification of the nature and extent of the restrictions on uses and activities established herein.
- ii. Owner, at the time that it submits any building permit application for construction within the Restricted Areas to the City of Woburn, must submit to MassDEP and EPA a copy of its building permit application, and, upon receipt, a copy of any certificate of use and occupancy or other final permit or approval issued in connection with its building permit application.
- 6. All Other Institutional and Land Use Controls.
 - A. <u>Emergency Excavation</u>. Excavation in case of emergencies such as utility line repair or responding to fire or flood is permitted in accordance with a standard provision as set forth in paragraph 6 ("Emergency Excavation") of the NAUL attached to this Design Statement.
- 7. <u>Implementation of Notices</u>. For the reasons described above and in relevant EPA decision documents, Notice(s) of Activity and Use Limitation should be implemented and recorded at the Site pursuant to CERCLA, the NCP, and regulations set forth in the Massachusetts Contingency Plan at 310 Code of Massachusetts Regulations Sections 40.0111(8), 40.1070(4), and (as applicable) 40.1074.

Date: 11-16-/6

Bryan Olson, Director

Office of Site Remediation and Restoration Environmental Protection Agency, Region I



Industri-Plex Superfund Site Notice of Activity and Use Limitation Exhibit I Property Address: 100 Atlantic Avenue (Tax Lot 10-01-07) Woburn, MA 01801 Plan of Restricted Areas Lot IC – 31

EXHIBIT I

WORK PROTOCOLS

Industri-Plex Superfund Site
Notice of Activity and Use Limitation
Exhibit I
Page 1 of 19

Property Address: 100 Atlantic Avenue (Tax Lot 10-01-07) Woburn, MA 01801
Plan of Restricted Areas Lot IC - 31

EXHIBIT I

Work Protocols

SECTION I. GENERAL

- 1. <u>Title</u>. This exhibit, which will be referred to as the "Work Protocols," is an attachment to an instrument entitled "Notice of Activity and Use Limitation" (hereinafter, the "Institutional Controls" or "NAUL"), dated August 31, 2021 and recorded and/or registered herewith, in the Middlesex South Registry of Deeds/Land Registration Office.
- 2. <u>Definitions</u>. Unless otherwise defined herein, the terms used in the Work Protocols will have the meanings set forth in Exhibit A ("Definitions") of the NAUL.
- 3. Applicability. Whenever the NAUL identifies an activity or use as inconsistent with maintaining the Remedy for a particular class of land, as specified in Paragraph 4 of the NAUL, unless conducted in strict compliance with the Work Protocols (hereinafter, an "Inconsistent Activity or Use"), or otherwise requires compliance with the Work Protocols, Owner must comply with the terms and provisions of this exhibit, including without limitation Paragraphs 4 through 15, inclusive, in order to maintain the Remedy and to avoid compromising the Permanent Solution that has been achieved for the Site.
- 4. <u>Submissions</u>. All submissions made pursuant to the Work Protocols must be made in accordance with the requirements of Paragraph 8 ("Notices; Change of Address") of the NAUL.
 - 5. General Requirement.
 - A. The Work Protocols require Owner:
 - i. to prepare and submit a work plan in connection with the proposed Inconsistent Activity or Use; and in order to comply with certain obligations to cure a Remedy Failure;
 - ii. to obtain certain approvals where specified;
 - iii. to prepare and submit a completion report when the work described in the work plan is finished;
 - iv. if the proposed Inconsistent Activity or Use would result in a permanent change to the Institutional Controls, to modify the Institutional Controls by preparing and submitting revised As Built Records and/or an

Industri-Plex Superfund Site
Notice of Activity and Use Limitation
Exhibit I
Page 2 of 19

Property Address: 100 Atlantic Avenue (Tax Lot 10-01-07) Woburn, MA 01801 Plan of Restricted Areas Lot IC – 31

amendment to the NAUL, and related documentation, for review and approval;

- v. to engage an Independent Professional or, where permitted, a Qualified Professional to perform certain of these requirements; and
- vi. in some instances, to retain other professionals, such as a registered land surveyor, to prepare certain submittals.

B. More particularly:

- i. Owner must prepare and submit in writing to MassDEP and EPA, with a copy to Coordinator for Settling Parties:
 - a. a work plan, prior to conducting the proposed Inconsistent Activity or Use at the Property, or when required as part of an obligation to repair a Remedy Failure;
 - b. a revised work plan, if certain contingencies arise; and
 - c. a completion report after completing the work; and
 - d. under certain circumstances, if specified, proposed revised As Built Records and/or a proposed amendment to the Institutional Controls, in accordance with Paragraph 7 ("Proposed Changes in Activities and Uses; Amendments") of the NAUL.
- ii. Owner must prepare all submittals, obtain any necessary approvals, provide any necessary notifications, and record and/or register any approved amendment, all in accordance with the requirements set forth in Section II, below, according to the class of land where the work is to be performed, and Paragraph 7 ("Proposed Changes in Activities and Uses; Amendments"), if a NAUL amendment is required. Owner must engage an Independent Professional or, where permitted, a Qualified Professional to perform certain requirements, as specified in Section II, below. In the event that the Inconsistent Activity or Use will be performed on multiple classes of land, then the requirements for the most restrictive class of land would apply, except for those technical requirements which are specific to each separate class of land. For purposes of the preceding requirement, Class D Land is the most restrictive and Class A Land is the least restrictive.
- iii. Owner must perform all work in accordance with the work plan and/or revised work plan, as submitted or, if applicable, as approved.

Industri-Plex Superfund Site Notice of Activity and Use Limitation Exhibit I Page 3 of 19 Property Address: 100 Atlantic Avenue (Tax Lot 10-01-07) Woburn, MA 01801 Plan of Restricted Areas Lot IC – 31

Once Owner has begun work pursuant to an approved work plan, the terms and conditions of the work plan, as approved, and all related requirements of the Work Protocols will be enforceable by MassDEP, in the same manner as an obligation or condition as set forth in Paragraph 5 ("Obligations and Conditions Necessary to Maintain the Remedy") in the NAUL; and EPA may have additional enforcement authority pursuant to the Consent Decree.

- iv. Owner must satisfy all other applicable requirements of the Work Protocols.
- 6. Financial Assurance Requirement. If the estimated total cost of performing a proposed work plan, as approved, exceeds twenty-five thousand dollars (\$25,000), then Owner must provide written financial assurance of Owner's ability to perform such work plan, in a form approved by MassDEP and EPA, such as a surety bond guaranteeing payment, a surety bond guaranteeing performance, an irrevocable standby letter of credit, or such other financial mechanism as may be accepted by MassDEP and EPA. MassDEP and EPA reserve the right to require Owner to establish a standby trust in connection with Owner's written financial assurance. The financial assurance must provide that, upon MassDEP's or EPA's determination that Owner has failed in whole or in part to comply with the terms of the work plan or the NAUL, MassDEP or EPA (as MassDEP and EPA may agree) will have the right to promptly obtain, without the consent of Owner, exclusive direction and control over the transfer, use and disbursement of the secured funds or performance benefits to complete the actions, in whole or in part, required by the work plan or the NAUL.

7. Establishment of Standard Work Plans.

- A. Owner may submit to MassDEP and EPA, with a copy to Coordinator for the Settling Parties, a written request to approve a standard work plan for a routine, recurring Inconsistent Activity or Use, each occurrence of which would not require an amendment to the NAUL, in lieu of submitting a work plan for each occurrence of such Inconsistent Activity or Use.
- B. Each proposed standard work plan must be submitted in writing, must be prepared or reviewed by an Independent Professional, and must include his or her opinion that the particular standard work plan complies with the applicable requirements of Paragraph 13 ("Health and Safety Plan"), Paragraph 14 ("Materials Management and Sampling Protocol") and Paragraph 15 ("Cover and Clean Corridors Protocol") of this exhibit, and any applicable requirements of the NAUL.
- C. Any approval of a standard work plan by MassDEP and EPA will only be valid if in writing, and may be made upon such terms and conditions as MassDEP and EPA deem appropriate. Any such terms and conditions will be deemed a part of that particular approved standard work plan. MassDEP's and

Industri-Plex Superfund Site Notice of Activity and Use Limitation Exhibit I Page 4 of 19 Property Address: 100 Atlantic Avenue (Tax Lot 10-01-07) Woburn, MA 01801 Plan of Restricted Areas Lot IC - 31

EPA's approval of a particular standard work plan will remain in effect until the approval either expires by its terms or is withdrawn by MassDEP or EPA in writing.

- D. An Inconsistent Activity or Use conducted pursuant to an approved standard work plan would not otherwise be subject to the Work Protocols, in order to maintain the Remedy and avoid compromising the Permanent Solution that has been achieved at the Site, provided that Owner satisfies all of the following requirements.
 - i. Advance Written Notice. Owner provides MassDEP and EPA, respectively, with a copy to the Coordinator for the Settling Parties, fourteen (14) days' advance written notice of the start date of the work to be performed pursuant to a standard work plan. The notice must identify:
 - a. the location of the Inconsistent Activity or Use to be performed,
 - b. the applicable approved standard work plan,
 - c. the entity which will perform the Inconsistent Activity or Use, and
 - d. if required by the approved standard work plan, the name and license number of the Independent Professional or, where permitted, the Qualified Professional whom Owner has engaged to oversee the Inconsistent Activity or Use;
 - ii. <u>Terms and Conditions</u>. Owner complies with the terms and conditions of the applicable approved standard work plan; and
 - iii. <u>Completion Report</u>. Owner prepares and submits a completion report in accordance with the requirements of Section III ("Completion Report Requirements"), below.

Industri-Plex Superfund Site Notice of Activity and Use Limitation Exhibit I Page 5 of 19 Property Address: 100 Atlantic Avenue (Tax Lot 10-01-07) Woburn, MA 01801
Plan of Restricted Areas Lot IC – 31

SECTION II. WORK PLAN REQUIREMENTS

- 8. Work Plan Requirements for Class C Land and Class D Land. For any Inconsistent Activity or Use, and/or when required to repair a Remedy Failure, to be performed in whole or in part within Class C Land and/or Class D Land, the following requirements must be satisfied. If approval for a work plan is not expressly required, then a work plan would be presumptively approved after the requisite time period has expired, barring notice from MassDEP or EPA.
 - A. <u>Activity or Use above Contaminated Media</u>. If the Inconsistent Activity or Use would disturb the Cover, but not fully penetrate through to the Contaminated Soil or Contaminated Groundwater below, then:
 - i. a Qualified Professional must prepare or review the work plan, unless the Inconsistent Activity or Use would result in a Permanent Cover Modification, in which case an Independent Professional must prepare and/or review the work plan;
 - ii. the work plan must be submitted no less than thirty (30) days prior to the initiation of the Inconsistent Activity or Use;
 - iii. the work plan must include the following items:
 - a. a description of the proposed Inconsistent Activity or Use as it pertains to the Remedy, including without limitation any disturbance of the Cover;
 - b. a schedule for the performance of the Inconsistent Activity or Use, including without limitation a schedule of times and duration for any open excavation;
 - c. a map and, if necessary, a surveyed plan showing the location of the proposed Inconsistent Activity or Use, which MassDEP or EPA may also require at either's respective sole discretion;
 - d. the names, addresses and telephone numbers of Owner's primary contacts for the proposed Inconsistent Activity or Use, including without limitation Owner, its lessees or other parties responsible for submitting the work plan, its or their contractors and consultants, and the Qualified Professional or, if applicable, the Independent Professional, engaged to prepare or review the work plan;

Industri-Plex Superfund Site Notice of Activity and Use Limitation Exhibit I Page 6 of 19 Property Address: 100 Atlantic Avenue (Tax Lot 10-01-07) Woburn, MA 01801 Plan of Restricted Areas Lot IC - 31

- iv. the work plan must satisfy the applicable requirements of Paragraph 15 ("Cover and Clean Corridors Protocol") of this exhibit; and
- v. the Qualified Professional or the Independent Professional, as the case may be, must provide a written opinion that the work plan complies with the applicable requirements of Paragraph 15 ("Cover and Clean Corridors Protocol") of this exhibit, and any applicable requirements of the NAUL.
- B. <u>Accidental Exposure of Contaminated Media</u>. In the event that Owner or any other party performing an Inconsistent Activity or Use pursuant to subparagraph 8.A. of this exhibit, above, fully penetrates the Cover through to the Contaminated Soil or Contaminated Groundwater below, then Owner or such other party must:
 - i. immediately cease work in the area where the Cover penetration occurred until a revised work plan is approved, as set forth below, and secure the area in order to prevent the release of, or exposure to, such material, or any run-on or run-off, and otherwise comply with the requirements of section ii. ("Temporary On-Site Storage") of subparagraph 14.A. ("Management of Soils and Sediments") and section ii. ("Temporary On-Site Storage") of subparagraph 14.B. ("Management of Groundwater and Water from Dewatering");
 - ii. immediately orally notify MassDEP and EPA of such event, and no later than seven (7) days after the date of such event submit written notification thereof to MassDEP and EPA, respectively, with a copy to the Coordinator for the Settling Parties:
 - iii. submit a revised work plan in accordance with the requirements of subparagraph 8.C. ("Activity or Use within Contaminated Media"), except that it must be submitted no later than thirty (30) days after the date of such event rather than sixty (60) days prior to initiation of the Inconsistent Activity or Use; and
 - iv. promptly perform the approved work plan.
- C. <u>Activity or Use within Contaminated Media</u>. If the Inconsistent Activity or Use would fully penetrate the Cover through to the Contaminated Soil or Contaminated Groundwater below, or otherwise disturb Contaminated Soil or Contaminated Groundwater, then:
 - i. an Independent Professional must prepare or review the work plan;
 - ii. Owner must obtain MassDEP's and EPA's written approval of the work plan before commencing the proposed Inconsistent Activity or Use;
 - iii. the work plan must be submitted no less than sixty (60) days prior to initiation of the Inconsistent Activity or Use;

Industri-Plex Superfund Site
Notice of Activity and Use Limitation
Exhibit I
Page 7 of 19

Property Address: 100 Atlantic Avenue (Tax Lot 10-01-07) Woburn, MA 01801 Plan of Restricted Areas Lot IC - 31

- iv. the work plan must include the following items:
- a. a description of the proposed Inconsistent Activity or Use as it pertains to the Remedy, including without limitation any disturbance of the Cover:
- b. a schedule for the performance of the Inconsistent Activity or Use, including without limitation a schedule of times and duration for any open excavation;
- c. a map and, if necessary, a surveyed plan showing the location of the proposed Inconsistent Activity or Use, which MassDEP or EPA may also require at either's respective sole discretion;
- d. the names, addresses and telephone numbers of Owner's primary contacts for the proposed Inconsistent Activity or Use, including without limitation Owner, its lessees or other parties responsible for submitting the work plan, its or their contractors and consultants, and the Independent Professional engaged to prepare or review the work plan;
- e. a Health and Safety Plan, prepared in accordance with the requirements of Paragraph 13 ("Health and Safety Plan") of this appendix;
- f. estimates of the volume of soils, sediments, surface water, and/or groundwater that would be excavated, stored, contained and/or disposed of;
- g. an estimate of the total cost of performing the proposed work plan, including all construction (e.g., labor and materials) and related transactional costs (including, but not limited to, planning, engineering design, inspection, and documentation costs); and
- h. a financial assurance, if required by Paragraph 6 ("Financial Assurance Requirement") of this exhibit, as provided therein;
- v. the work plan must satisfy the following requirements:
- a. the requirements of Paragraph 14 ("Materials Management and Sampling Protocol") of this exhibit; and
- b. the requirements of Paragraph 15 ("Cover and Clean Corridors Protocol") of this exhibit; and
- vi. the Independent Professional must provide a written opinion that the work plan complies with the requirements of Paragraph 13 ("Health and Safety Plan"), Paragraph 14 ("Materials Management and Sampling Protocol") and

Industri-Plex Superfund Site
Notice of Activity and Use Limitation
Exhibit I
Page 8 of 19

Property Address: 100 Atlantic Avenue (Tax Lot 10-01-07) Woburn, MA 01801 Plan of Restricted Areas Lot IC – 31

Paragraph 15 ("Cover and Clean Corridors Protocol") of this exhibit, and any applicable requirements of the NAUL.

- 9. Work Plan Requirements for Class A Land and Class B Land. For any Inconsistent Activity or Use to be performed in whole or in part within Class A Land and/or Class B Land:
 - A. an Independent Professional must prepare or review the work plan;
 - B. the work plan must be submitted no less than thirty (30) days prior to initiation of the Inconsistent Activity or Use;
 - C. the work plan must include the following items:
 - i. a description of the proposed Inconsistent Activity or Use;
 - ii. a schedule for the performance of the Inconsistent Activity or Use;
 - iii. a map and/or, upon the request of MassDEP or EPA, a surveyed plan showing the location of the proposed Inconsistent Activity or Use;
 - iv. the names, addresses and telephone numbers of Owner's primary contacts for the proposed Inconsistent Activity or Use, including without limitation Owner, its lessees or other parties responsible for submitting the work plan, its or their contractors and consultants, and the Independent Professional engaged to prepare or review the work plan; and
 - v. a Health and Safety Plan, prepared in accordance with the requirements of Paragraph 13 ("Health and Safety Plan") of this exhibit, unless the Inconsistent Activity or Use is to be performed wholly within_Class A Land, in which case if it can be demonstrated to the satisfaction of the MassDEP and EPA that Contaminated Groundwater is not present in or near the area of all proposed intrusive work, then such a health and safety plan would not be required;
 - D. the work plan must satisfy the following requirements:
 - i. the applicable requirements of Paragraph 14 ("Materials Management and Sampling Protocol") of this exhibit; and
 - ii. a financial assurance, if required by Paragraph 6 ("Financial Assurance Requirement") of this exhibit, as provided therein;
 - E. the Independent Professional must provide a written opinion that the work plan complies with the requirements of Paragraph 13 ("Health and Safety Plan"), the applicable requirements of Paragraph 14 ("Materials Management and Sampling Protocol"), and any applicable requirements of the NAUL; and

Industri-Plex Superfund Site Notice of Activity and Use Limitation Exhibit I Page 9 of 19 Property Address: 100 Atlantic Avenue (Tax Lot 10-01-07) Woburn, MA 01801 Plan of Restricted Areas Lot IC – 31

- F. in the event that Owner or any other party performing an Inconsistent Activity or Use pursuant to subparagraphs 9.A. through 9.E. of this exhibit, above, discovers Contaminated Soil during the performance of such Inconsistent Activity or Use, then Owner or such other party must:
 - i. if the work plan was prepared for an Inconsistent Activity or Use solely within Class A Land, immediately cease work in the area where the Contaminated Soil was discovered, until a revised work plan is approved, as set forth below, and secure the area in order to prevent the release of, or exposure to, such material, or any run-on or run-off, and otherwise comply with the requirements of section ii. ("Temporary On-Site Storage") of subparagraph 14.A. ("Management of Soils and Sediments");
 - ii. immediately orally notify MassDEP and EPA of such discovery, and no later than seven (7) days after the date of such event submit written notification thereof to MassDEP and EPA, with a copy to the Coordinator for the Settling Parties
 - iii. submit a revised work plan in accordance with the requirements of subparagraph 8.C ("Activity or Use within Contaminated Media"), as applicable, no later than thirty (30) days after the date of such discovery, containing a proposal either:
 - a. to reclassify the land to Class C Land or Class D Land, requiring a new Cover over the Contaminated Soil, in which case the revised work plan must demonstrate that the applicable requirements of Paragraph 15 ("Cover and Clean Corridors Protocol") of this exhibit are satisfied; or
 - b. to excavate and dispose of the Contaminated Soil, in which case the revised work plan must demonstrate that the applicable requirements of Paragraph 14 ("Materials Management and Sampling Protocol") of this exhibit are satisfied;
 - iv. promptly submit, along with the revised work plan, the written opinion of an Independent Professional that the revised work plan complies with the requirements of subparagraph 9.F.iii., above, and any applicable requirements of the NAUL;
 - v. obtain MassDEP's and EPA's written approval of the revised work plan prior to the commencement of the Inconsistent Activity or Use set forth in the revised work plan; and
 - vi. promptly perform the approved revised work plan.

Industri-Plex Superfund Site Notice of Activity and Use Limitation Exhibit I Page 10 of 19 Property Address: 100 Atlantic Avenue (Tax Lot 10-01-07) Woburn, MA 01801 Plan of Restricted Areas Lot IC – 31

SECTION III. COMPLETION REPORT REQUIREMENTS.

- 10. Completion Report Requirements for Class C Land and Class D Land. After completion of any Inconsistent Activity or Use conducted in whole or in part within Class C Land or Class D Land requiring submission of a work plan in order to maintain the Remedy and avoid compromising the Permanent Solution that has been achieved at the Site, including without limitation any Inconsistent Activity or Use conducted pursuant to Paragraph 7 ("Establishment of Standard Work Plans") of this exhibit, or Paragraph 5 ("Obligations and Conditions Necessary to Maintain the Remedy") of the NAUL:
 - A. If the Inconsistent Activity or Use disturbed the Cover without fully penetrating through to the Contaminated Soil or Contaminated Groundwater below, then:
 - i. the completion report must be submitted in writing, no more than thirty (30) days following completion of all work pursuant to the work plan;
 - ii. the completion report must be prepared or reviewed by a Qualified Professional, and must include his or her opinion that the Inconsistent Activity or Use has been performed in compliance with the work plan, as approved, including sufficient supporting information; and
 - iii. if, as a result of the Inconsistent Activity or Use, a Permanent Cover Modification is implemented, then Owner must also:
 - a. obtain MassDEP's and EPA's written approval of the revised As Built Records, including fully and adequately addressing any comments or concerns that MassDEP or EPA may identify in connection with either's respective review prior to issuing such approval, and no later than thirty (30) days after MassDEP and EPA issue such approval, Owner must submit two (2) copies of the revised As Built Records, as approved, to MassDEP and to EPA for retention in the Document Repository; and
 - b. if such Permanent Cover Modification results in or requires, as MassDEP and EPA, in either's respective sole discretion, may determine, a change in the areal extent of the boundaries of any of the Restricted Areas, the Engineered Cover and/or the Equivalent Cover as shown on the Plan of Restricted Areas, then Owner must also comply with the requirements of Paragraph 7 ("Proposed Changes in Activities and Uses; Amendments") of the NAUL;
 - B. If the Inconsistent Activity or Use fully penetrated the Cover through to the Contaminated Soil or Contaminated Groundwater below, or resulted in a Permanent Cover Modification and/or new or replacement Cover, then:

Industri-Plex Superfund Site Notice of Activity and Use Limitation Exhibit I Page 11 of 19 Property Address: 100 Atlantic Avenue (Tax Lot 10-01-07) Woburn, MA 01801 Plan of Restricted Areas Lot IC – 31

- i. the completion report must be submitted in writing, no more than sixty (60) days following completion of all work pursuant to the work plan;
- ii. the completion report must demonstrate compliance with the work plan and Section IV ("Technical Requirements") of this exhibit, and must include without limitation sufficient supporting information such as sampling results, disposal information, if applicable, and any Independent Professional opinion(s) required by Section IV ("Technical Requirements") of this exhibit;
- iii. the completion report must be prepared or reviewed by an Independent Professional, and must include his or her opinion that the Inconsistent Activity or Use has been performed in compliance with the work plan, as approved; and
- iv. if, as a result of the Inconsistent Activity or Use, a Permanent Cover Modification and/or new Cover is implemented, then the completion report must also include an Independent Professional's opinion in accordance with subparagraph 15.C.vi. of this exhibit, and Owner must also:
 - a. obtain MassDEP's and EPA's written approval of the revised As Built Records, including fully and adequately addressing any comments or concerns that MassDEP or EPA may identify in connection with either's respective review prior to issuing such approval, and no later than thirty (30) days after MassDEP and EPA issue such approval, Owner must submit two (2) copies of the revised As Built Records, as approved, to MassDEP and to EPA for retention in the Document Repository; and
 - b. if such Permanent Cover Modification results in or requires, as MassDEP or EPA, in either's respective sole discretion, may determine, a change in the areal extent of the boundaries of any of the Restricted Areas, the Engineered Cover and/or the Equivalent Cover as shown on the Plan of Restricted Areas, then Owner must also comply with the requirements of Paragraph 5 ("Proposed Changes in Activities and Uses; Amendments") to the NAUL.

11. Completion Report Requirements for Class A Land and Class B Land.

- A. Except as provided in subparagraph 11.B., of this exhibit, after completion of any restricted Inconsistent Activity or Use conducted in whole or in part within Class A Land or Class B Land, including without limitation any Inconsistent Activity or Use conducted pursuant to Paragraph 7 ("Establishment of Standard Work Plans") of this exhibit:
 - i. the completion report must be submitted in writing no more than thirty (30) days following completion of all work pursuant to the work plan;

Industri-Plex Superfund Site Notice of Activity and Use Limitation Exhibit I Page 12 of 19 Property Address: 100 Atlantic Avenue (Tax Lot 10-01-07) Woburn, MA 01801 Plan of Restricted Areas Lot IC – 31

- ii. the completion report must demonstrate compliance with the work plan and Section IV ("Technical Requirements") of this exhibit, and must include without limitation sufficient supporting information such as sampling results, disposal information, if applicable, and any other Independent Professional opinion(s) required by Section IV ("Technical Requirements") of this exhibit;
- iii. the completion report must be prepared or reviewed by an Independent Professional, and must include his or her opinion that the Inconsistent Activity or Use has been performed in compliance with the work plan, as approved; and
- iv. if, as a result of the Inconsistent Activity or Use, an existing Clean Corridor is permanently modified or a new Clean Corridor is established, then Owner must also:
 - a. obtain MassDEP's and EPA's written approval of the revised As Built Records, including fully and adequately addressing any comments or concerns that MassDEP or EPA may identify in connection with either's respective review prior to issuing such approval, and no later than thirty (30) days after MassDEP and EPA issue such approval, Owner must submit two (2) copies of the revised As Built Records, as approved, to MassDEP and to EPA for retention in the Document Repository; and
 - b. if such permanent modification to an existing Clean Corridor results in or requires, as MassDEP or EPA, in either's respective sole discretion, may determine, a change in the areal extent of the boundaries of the Clean Corridor as shown on the Plan of Restricted Areas, and/or if Owner establishes any new Clean Corridors, then Owner must also comply with the requirements of Paragraph 7 ("Proposed Changes in Activities and Uses; Amendments") of the NAUL.
- B. If, during the performance of any Inconsistent Activity or Use pursuant to Paragraph 9 of this exhibit, Owner elects to reclassify a portion of land to Class C Land or Class D Land and constructs new Cover over the Contaminated Soil pursuant to subparagraph 9.F. of this exhibit, then, for any Inconsistent Activity or Use conducted in that area of the Property, in lieu of complying with the requirements of subparagraph 11.A. of this exhibit, Owner must comply with the completion report requirements for Class C Land and Class D Land applicable to new Cover, set forth in subparagraph 10.B. of this exhibit.

Industri-Plex Superfund Site Notice of Activity and Use Limitation Exhibit I Page 13 of 19 Property Address: 100 Atlantic Avenue (Tax Lot 10-01-07) Woburn, MA 01801 Plan of Restricted Areas Lot IC – 31

SECTION IV. TECHNICAL REQUIREMENTS

- 12. <u>Reference Information</u>. Technical documents at the Document Repository and other documents or information pertaining to the Site may be reviewed as reference material for satisfying the requirements of this Section IV ("Technical Requirements"). For Class C Land and Class D Land, original As Built Records and/or other plans are contained in the Cover Certification Report.
- 13. <u>Health and Safety Plan</u>. The Health and Safety Plan (the "HSP") must be prepared in accordance with the requirements in 29 CFR §1910.120, as amended, and/or any and all similar and relevant laws, rules, or regulations then existing. The HSP must be approved by a Certified Industrial Hygienist ("CIH"). The plan must include, but not be limited to, the following items:
 - A. <u>Contaminant Information</u>. Information on the nature, extent and concentrations of Contaminated Soil, Contaminated Groundwater and other Hazardous Substances, if any, which are anticipated to be present in the media that would be impacted by the Inconsistent Activity or Use proposed in the work plan;
 - B. <u>Description of Tasks</u>. A description of tasks which may involve exposure to Contaminated Soil, Contaminated Groundwater and other Hazardous Substances;
 - C. Safety Precautions. A description of anticipated actions to protect the health. safety, and welfare of workers and the general public during the performance of the Inconsistent Activity or Use proposed in the work plan. Actions may include, but would not necessarily be limited to, air monitoring, dust control, odor control, and erosion and sedimentation control measures. Such measures must be employed when the Independent Professional and/or the Safety Officer designated in the HSP determines through site-specific research, visual or olfactory observations and/or monitoring that they are necessary. Intrusive activities into groundwater in any class of land may cause exposure to volatile organic compounds and/or elevated metal levels (particularly arsenic). Monitoring of volatile organic compounds and appropriate direct contact protection measures must be conducted for such activities. For intrusive activities performed in Class B Land, Class C Land, and Class D Land, whether into groundwater or only soils, an action level for total particulates must be established to trigger immediate dust suppression measures and the upgrade of the level of protection as necessary. In addition, such activities may cause the release of hydrogen sulfide and other odorous gases from Contaminated Soils. An action level must also be established for such odorous gases. A supply of odor control materials (e.g., clean fill and/or odor suppressant foam) must be readily available for use in the area where the intrusive activities are conducted;
 - D. <u>Physical and Biological Hazards</u>. Discussion of all relevant potential physical and biological hazards;

Industri-Plex Superfund Site Notice of Activity and Use Limitation Exhibit I Page 14 of 19 Property Address: 100 Atlantic Avenue (Tax Lot 10-01-07) Woburn, MA 01801 Plan of Restricted Areas Lot IC – 31

- E. <u>Informing Workers</u>. A requirement that all persons engaged in the work read and acknowledge the provisions of the HSP, and document compliance with said provisions; and
- F. Worker Training. A requirement that all persons engaged in the work have received appropriate and current training in matters of Health and Safety in accordance with 29 CFR §1910.120, as amended, and/or any and all similar and relevant laws, rules, or regulations then existing.
- 14. Materials Management and Sampling Protocol.
- A. <u>Management of Soils and Sediments</u>. For Class B Land, Class C Land and Class D Land, the following management requirements must be applied to soils and sediments, associated materials and personal protective equipment:
 - i. <u>General</u>. Excavated soils and sediments generated while performing work at the Property must be stored, sampled and analyzed by an Independent Professional prior to disposal. All soil, sediments and associated materials and personal protective equipment, must be managed and disposed of in accordance with the opinion of an Independent Professional and in compliance with all applicable federal, state and local laws, regulations and ordinances;
 - ii. <u>Temporary On-Site Storage</u>. Excavated soils and sediments stored on the Property must be covered with and stored on impermeable material to contain the excavated soil and prevent precipitation infiltration. The excavation and the excavated soil must be bermed around its perimeter to collect precipitation run-off and prevent run-on. Saturated soils requiring dewatering must be dewatered and water from such dewatering must be collected and managed in accordance with subparagraph 14.B. The excavation and the excavated soil must be designed and marked appropriately to prevent unauthorized access. Soils and sediments excavated, collected, used, and subsequently placed and/or stored onsite must be sampled and properly disposed of within ninety (90) days from the date such onsite storage is commenced;
 - iii. Soil brought onto, or moved from within, the Property. Soil brought on to, or moved from within, the Property to be used as Cover or within Clean Corridors must first be sampled and analyzed to show that it is below the applicable MCP Reportable Concentration standards;
 - iv. <u>Due Care</u>. Care must be taken to avoid mixing Contaminated Soil with clean fill; and
 - v. <u>Disposal Alternatives</u>. Subject to the requirements of subparagraph 14.A.i, disposal alternatives for soils and sediments include, but are not limited to, the following options:

Industri-Plex Superfund Site Notice of Activity and Use Limitation Exhibit I Page 15 of 19 Property Address: 100 Atlantic Avenue (Tax Lot 10-01-07) Woburn, MA 01801 Plan of Restricted Areas Lot IC – 31

- a. <u>Sampled Soils and Sediments which are Contaminated Soils</u>. Any soils and sediments which are determined to contain Contaminated Soils after sampling and analysis:
 - (i) may be disposed of at a permitted off-site facility, compliant with 40 C.F.R. § 300.440, following fifteen (15) days' advance, written notice to MassDEP and EPA; or
 - (ii) may be placed below the Cover anywhere within OU 1 with the permission of the owner of the property where such placement would occur and subject to and in accordance with the requirements of the NAUL applicable to that property, provided that the Independent Professional's opinion includes a determination that such placement would not degrade the receiving area by introducing new contaminants;
- b. <u>Unsampled Soils and Sediments</u>. Unsampled, excavated soils and sediments may be placed back into the excavation from which they were originally removed, below the Cover, if any, and within the same Class of Land. Alternatively, unsampled, excavated soils may be placed below the Cover, if any, within the same Class of Land, elsewhere on the Property, subject to the Work Protocols applicable to Class B Land, Class C Land and/or Class D Land, as the case may be.
- B. <u>Management of Groundwater and Water from Dewatering</u>. For all Restricted Areas, the following management requirements must be applied to groundwater, water from dewatering activities, associated materials, and personal protective equipment:
 - i. <u>General</u>. Groundwater and water from dewatering activities generated while performing work at the Property must be contained, sampled and analyzed by an Independent Professional prior to disposal. Such water, associated materials and personal protective equipment must be managed, treated as necessary, and disposed of in accordance with the opinion of an Independent Professional and in compliance with all applicable federal, state and local laws, regulations and ordinances;
 - ii. <u>Temporary On-Site Storage</u>. Groundwater, water from dewatering activities, and other contaminated materials (*e.g.*, personal protective equipment) extracted, pumped, excavated, collected, and subsequently placed and/or stored on the Property must be properly disposed of within ninety (90) days from the date such on-site storage is commenced.

Industri-Plex Superfund Site Notice of Activity and Use Limitation Exhibit I Page 16 of 19 Property Address: 100 Atlantic Avenue (Tax Lot 10-01-07) Woburn, MA 01801 Plan of Restricted Areas Lot IC - 31

- C. <u>Sampling</u>. For all Restricted Areas, the following sampling requirements must be applied:
 - i. <u>General</u>. Sampling of all relevant media (e.g., soil, sediment, groundwater, surface water and other materials) must be sufficient to assure adequate characterization for the end use of the materials (including any discharge or disposal) in accordance with state and federal law and this Section IV ("Technical Requirements"), and as required by an Independent Professional;
 - ii. <u>Confirmatory Sampling</u>. The work plan must specify sampling details and identify sampling locations. For purposes of reclassification or after removal of Contaminated Soil, sampling must include, at a minimum, the bottom and all four sides of an excavation and/or sufficient coverage of the subject area, as required by the Independent Professional.

15. Cover and Clean Corridors Protocol.

A. <u>Excavation</u>. In the excavation of Cover and Clean Corridors, the following protocol must be applied:

i. Soil, Geotextile and/or Geomembrane Cover.

- a. Unless the approved work plan provides otherwise, digging within twelve (12) inches of the geotextile fabric or geomembrane material of the Cover must be done with care by hand to locate and avoid damage or penetration of the geotextile/geomembrane material, and to prevent mixing soil from above the geotextile/geomembrane material with Contaminated Soil from below; and
- b. Unless the approved work plan provides otherwise, soil from above the geotextile fabric or geomembrane material must be removed and segregated prior to cutting the geotextile/geomembrane material so that mixing of such soil and Contaminated Soil from below does not occur;
- ii. Asphalt or Concrete Cover. Broken asphalt or concrete Cover may be reused below the Cover in accordance with all applicable federal, state, and local regulations, policies and guidelines. No asphalt or concrete Equivalent Cover may be disposed of off the Property, unless the work plan includes a plan for the prior decontamination of the asphalt or concrete, or other alternative procedures;
- iii. <u>Inspections</u>. Owner must fully cooperate with MassDEP and EPA and their respective representatives seeking to inspect the work; and
- iv. <u>Supervision of Work</u>. Owner must retain an Independent Professional to supervise the excavation, if an Independent Professional developed or reviewed

Property Address: 100 Atlantic Avenue (Tax Lot 10-01-07) Woburn, MA 01801 Plan of Restricted Areas Lot IC - 31

the work plan. Owner must retain a Qualified Professional to supervise the excavation, if a Qualified Professional developed or reviewed the work plan.

B. Design.

- i. Replacement Cover and Clean Corridors. For the replacement of Cover and/or Clean Corridors, engineering plans and specifications of the work, stamped by a Professional Engineer (P.E., Civil), must be submitted with the work plan. Such plans must illustrate that, after the work, the structure and type of original Cover or Clean Corridor will be reproduced in accordance with the Cover Certification Report, as amended.
- ii. <u>Permanent Cover Modification and New Cover</u>. For the design of a Permanent Cover Modification and/or new Cover, the following protocols must be applied:
 - a. <u>Design Drawings</u>. New or revised design drawings, stamped by a Professional Engineer (P.E., Civil), must be submitted with the work plan;
 - b. Equivalent Protection. The new or revised design of the Cover must provide protection of human health and the environment, equivalent to or greater than that provided by similar types of Cover included as a part of the original 100% Remedial Design for OU 1 prepared by Golder and distributed for bidding in April 1992, a copy of which is on file in the Document Repository; and
 - c. <u>Design Criteria</u>. The new or revised Cover design must address the following design criteria:
 - (i) containment and isolation of Contaminated Soil to prevent contact by human receptors;
 - (ii) prevention of erosion by water, wind or use of the Property;
 - (iii) adequate resistance to frost action/heaving;
 - (iv) prevention of settlement or subsidence;
 - (v) management of surface water during and after construction, including provisions to withstand the effects of 25-year return period storms;

Industri-Plex Superfund Site Notice of Activity and Use Limitation Exhibit I Page 18 of 19 Property Address: 100 Atlantic Avenue (Tax Lot 10-01-07) Woburn, MA 01801 Plan of Restricted Areas Lot IC – 31

- (vi) ability to withstand customary and expected activities and uses;
 - (vii) long-term protectiveness; and
- (viii) location-specific requirements of all applicable federal, state and local laws, regulations and ordinances.
- iii. <u>Permanent Modifications to Existing Clean Corridors and New Clean Corridors</u>. For the design of permanent modifications to existing Clean Corridors and new Clean Corridors, design drawings, stamped by a Professional Engineer (P.E., Civil), must be submitted with the work plan.
- C. <u>Construction</u>. In the construction of replacement and new Cover and Clean Corridors, and Permanent Cover Modifications and permanent modifications to existing Clean Corridors, unless the approved work plan provides otherwise, the following protocol must be applied:
 - i. <u>Patching Geotextile or Geomembrane</u>. A patch of replacement or added geotextile or geomembrane layer of the Cover or Clean Corridor must be done in accordance with the original or most recent applicable design specifications for OU 1, and in accordance with the following requirements:
 - a. a patch of replacement or added geotextile must be sewn to the existing geotextile with a continuous seam if installed on a slope or, if it is not installed on a slope, the patch may be sewn as described above or placed with each edge overlapping the original Cover or Clean Corridor geotextile by a minimum of three (3) feet; and
 - b. a patch of replacement or added geomembrane must be bonded to existing geomembrane in a manner that will provide equivalent strength and durability to that of the original design;
 - ii. <u>Transitions and Tie-Ins</u>. Transitions within the Cover (i.e., where one type of Cover abuts a different type of Cover, or land without a Cover) and tie-ins for the Clean Corridors must be constructed in accordance with the original or most recent applicable design specifications for OU 1;
 - iii. <u>Inspections</u>. Owner must fully cooperate with MassDEP and EPA and their respective representatives seeking to inspect the work;
 - iv. <u>Supervision</u>. If the work would fully penetrate through the Cover or Clean Corridor to the Contaminated Soil or Contaminated Groundwater below, then Owner must retain an Independent Professional to supervise the construction and ensure compliance with the engineering plans and specifications. Otherwise,

Industri-Plex Superfund Site Notice of Activity and Use Limitation Exhibit I Page 19 of 19 Property Address: 100 Atlantic Avenue (Tax Lot 10-01-07) Woburn, MA 01801 Plan of Restricted Areas Lot IC - 31

Owner may retain a Qualified Professional to supervise the construction and ensure compliance with the engineering plans and specifications;

- v. <u>Surveying During Construction</u>. As necessary, Owner must retain a Massachusetts registered land surveyor to horizontally and vertically locate all aspects of the new Cover, replacement Cover and new Clean Corridors as they are being constructed, including but not limited to, the location of geotextile, geomembrane, clean fill, final ground elevation and all structures associated with the Cover or Clean Corridor design; and
- vi. As Built Records. For the completion report, Owner must produce new or revised As Built Records for new Cover, new Clean Corridors, Permanent Cover Modifications, and permanent modifications to Clean Corridors, as applicable. The As Built Records must be stamped by a Professional Engineer (P.E., Civil). For new Cover and Permanent Cover Modifications, the Independent Professional must also provide a written opinion that the As Built Records continue to support his or her original opinion on the protection of human health and the environment. The As Built Records must be of the same or equivalent quality and detail as the original As Built Records for the Property, if any, and must include without limitation the survey by the Massachusetts registered land surveyor, locating the horizontal and vertical extent of the Cover or Clean Corridor, required in subparagraph 15.C.v, above.

Industri-Plex Superfund Site Notice of Activity and Use Limitation Exhibit J Property Address: 100 Atlantic Avenue (Tax Lot 10-01-07) Woburn, MA 01801 Plan of Restricted Areas Lot IC – 31

EXHIBIT J

COVER INSPECTION PLAN (FOR CLASS C & D LAND ONLY)

Industri-Plex Superfund Site
Notice of Activity and Use Limitation
Exhibit J
Page 1 of 3

Property Address: 100 Atlantic Avenue (Tax Lot 10-01-07) Woburn, MA 01801 Plan of Restricted Areas Lot IC – 31

EXHIBIT J

Cover Inspection Plan

- 1. <u>Title</u>. This exhibit, which will be referred to as the "Cover Inspection Plan," is an attachment to an instrument entitled "Notice of Activity and Use Limitation" (hereinafter, "Institutional Controls" or "NAUL"), dated August 31, 2021, and recorded and/or registered herewith, in the Middlesex South Registry of Deeds/Land Registration Office.
- 2. <u>Definitions</u>. Unless otherwise defined herein, the terms used in the Cover Inspection Plan will have the meanings set forth in Exhibit A ("Definitions") of the NAUL.
- 3. Applicability. In accordance with Paragraph 5 ("Obligations and Conditions Necessary to Maintain the Remedy") of the NAUL, Owner must comply with the provisions of this exhibit when performing an inspection of the Cover or preparing a Cover inspection report, in order to maintain the Remedy and to avoid compromising the Permanent Solution that has been achieved for the Site.
- 4. <u>Purpose</u>. In order to ensure that Owner adequately fulfills its obligations to perform periodic Cover inspections and submit Cover inspection reports necessary to maintain the Remedy and to avoid compromising the Permanent Solution that has been achieved for the Site, Paragraphs 5 through 8 of this exhibit, inclusive, set forth the minimum Cover inspection and Cover inspection report requirements necessary in order to maintain the Remedy and to avoid compromising the Permanent Solution that has been achieved for the Site.
- 5. <u>Consideration of Potential Disturbance to the Cover</u>. Owner must consider potential disturbances to the Cover which may reasonably be anticipated to occur, including, without limitation:
 - A. insufficient vegetation resulting in erosion of the Cover by storm water runoff and/or wind;
 - B. woody growth whose roots could penetrate the Cover;
 - C. animal burrows;
 - D. cracks or fissures of the Cover resulting from excessive differential settlement;
 - E. potholes and other structural damage to the Cover;
 - F. disturbances or damage to the Cover by personnel and/or equipment; and
 - G. damage to the permanent surveyed monuments or any security fences.

Industri-Plex Superfund Site Notice of Activity and Use Limitation Exhibit J Page 2 of 3 Property Address: 100 Atlantic Avenue (Tax Lot 10-01-07) Woburn, MA 01801 Plan of Restricted Areas Lot IC-31

- 6. <u>Minimum Cover Inspection Requirements</u>. Each Cover inspection must at a minimum include a walkover of the Property and the establishment of a visual record of the inspection by means of video and/or photographs. Special attention must be given to each of the following:
 - A. Cover Integrity. The integrity of the Cover and documentation of wash-outs, erosion gullies, damage or deterioration and other breaks (such as cracks, potholes and ruts) in the Cover affecting its ability to prevent direct contact with underlying Contaminated Soils;
 - B. Subsidence. Any subsidence which may occur as a result of differential settlement must be recorded, especially as may affect the integrity of the geotextile fabric;
 - C. Vegetation. Vegetation must be monitored for (i) bare areas and/or areas without sufficient growth to prevent wind and/or water erosion, which must be noted for reseeding as part of Normal Maintenance; (ii) any woody growth, which must be noted for removal as part of Normal Maintenance before the roots can penetrate the geotextile fabric; and (iii) any undesirable wetland vegetation (e.g., phragmites, purple loosestrife, etc.), which must be noted for removal as part of Normal Maintenance;
 - D. Drainage Structures. The Cover associated with drainage areas and structures must be inspected for any damage which interferes with the original design and performance of the structure, or the structure's ability to serve as a Cover. The inspection must note any blockages which could impede or change the course of flow and cause erosion. Culverts must be noted for cleaning out as part of Normal Maintenance as appropriate to prevent flooding of upstream areas. The stormwater storage areas must be checked for erosion, clogging, and accumulation of sediment; and
 - E. Survey Monuments. The permanent surveyed monuments delineating the boundaries of the Restricted Areas and the Property, and the security fences, must be inspected for possible damage; any such damage must be noted for repair or replacement as part of Normal Maintenance.
 - 7. <u>Inspection Conditions.</u> Inspections of the Cover must be performed when snow and ice are not covering the ground and no more than three (3) days after mowing of the Cover vegetation, if inspected during the summer months.

8. <u>Documentation and Reporting</u>.

A. The written inspection report must include a visual record of the inspection by means of videos and/or photographs with date stamp(s). Any required repair and/or maintenance work must be assessed and noted in the inspection report for performance in accordance with the Normal Maintenance provisions and Remedy Failure provisions (including the Work Protocols) of the NAUL, as appropriate. Written records of any

Industri-Plex Superfund Site Notice of Activity and Use Limitation Exhibit J Page 3 of 3 Property Address: 100 Atlantic Avenue (Tax Lot 10-01-07) Woburn, MA 01801 Plan of Restricted Areas Lot IC-31

interviews held with parties involved at the Property, particularly with its operation and maintenance, must be included in the inspection report.

B. Owner must retain copies of the inspection reports it submits.

Industri-Plex Superfund Site Notice of Activity and Use Limitation Exhibit K Property Address: 100 Atlantic Avenue (Tax Lot 10-01-07) Woburn, MA 01801 Plan of Restricted Areas Lot IC – 31

EXHIBIT K

EVIDENCE OF AUTHORITY

Industri-Plex Superfund Site
Notice of Activity and Use Limitation
Exhibit K
Page 1 of 2

Property Address: 100 Atlantic Avenue (Tax Lot 10-01-07) Woburn, MA 01801 Plan of Restricted Areas Lot IC – 31

EXHIBIT K

CERTIFICATE OF TRUSTEE OF RTC REALTY TRUST

Salvatore Amico, Trustee of the RTC Realty Trust, under Declaration of Trust dated June 9, 1998 and registered as Document Number 1068777, as noted on Certificate of Title No. 211735 filed with the Land Registration Office of the Middlesex South Registry of Deeds, hereby certifies that:

- 1. The undersigned is a duly appointed Trustee of the RTC Realty Trust and has not resigned or been removed.
- 2. The Trust is in full force and effect, has not been amended or modified, and has not been revoked as of the date hereof.
- 3. The undersigned has full power and authority and has been directed by the beneficiaries of the Trust to execute, deliver, record/register and perform a certain document entitled Notice of Activity and Use Limitation dated August 31, 2021, together with associated Exhibits (the "NAUL"), the Owner's letter consenting to use of the NAUL, the Recipient for Notice Designation, and all other documents associated with or related to the against certain premises situated at 100 Atlantic Avenue, Woburn, Middlesex County, Massachusetts, together with any other regreements, assignments, certificates, affidavits, and documents as may be necessary or desirable in effectuating said transaction, in order to comply with certain actions required by the Massachusetts Department of Environmental Protection and/or the United States Environmental Protection Agency pursuant to the Consent Decree entered on April 24, 1989, by the United States District Court for the District of Massachusetts in the matters styled United States v. Stauffer Chemical Company et al., Civil Action No. 89-0195-MC and Commonwealth of Massachusetts v. Stauffer Chemical Company et al., Civil Action No. 89-0196-MC, and recorded at the Middlesex South District Registry of Deeds in Book 19837, Page 476.
- 4. There are no facts which constitute conditions precedent to acts by the Trustee or which are in any other manner germane to affairs of the Trust.

1 :

Industri-Plex Superfund Site
Notice of Activity and Use Limitation
Exhibit K
Page 2 of 2

Property Address: 100 Atlantic Avenue (Tax Lot 10-01-07) Woburn, MA 01801 Plan of Restricted Areas Lot IC - 31

COMMONWEALTH OF MASSACHUSETTS

Suffolk, ss

On this <u>blad</u> day of <u>region</u>, 2021, before me, the undersigned notary public, personally appeared Salvatore Amido proved to me through satisfactory evidence of identification, which were <u>personal vertical action</u> to be the person whose name is signed on the preceding or attached document, and acknowledged to me that he signed it voluntarily for its stated purpose as Trustee of RTC Realty Trust.

AFTHERIA N. CHRONAS Notary (CHRONAS OMMONWEALTH OF MASSACHUSETTS)

My Commission Expires . April 6, 2023 Doc 01901607

Southern Middlesex LAND COURT Registry District

RECEIVED FOR REGISTRATION

On: Dec 13,2021 at 01:43P

Document Fee

105,00

Receipt Total:

\$420.00

NOTED ON: CERT 211735 BK 01188 PG 185

ALSO NOTED ON: